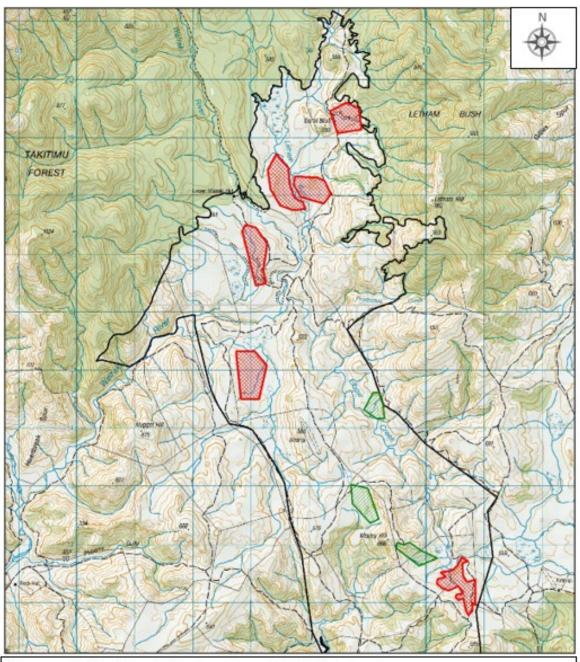
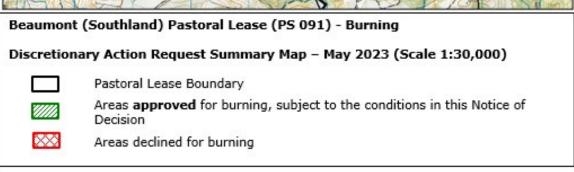
Operational Area – Burn

1. Topographical map showing the areas approved for burning on Beaumont (Southland) Station.





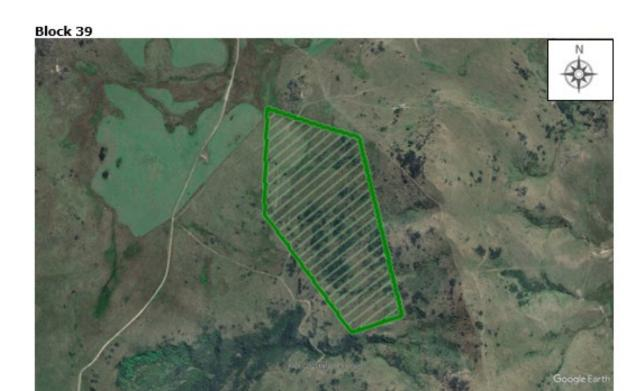
2. Google Earth image showing the areas approved for burning on Beaumont (Southland) Station.

Block 45



Blocks 34 and 36





3. Google Earth image showing the areas declined for burning on Beaumont (Southland) Station.

Block 46









