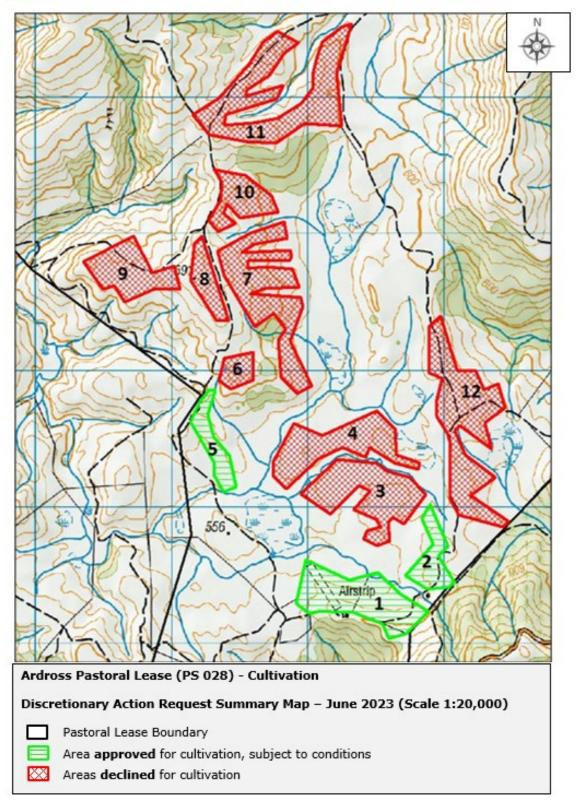
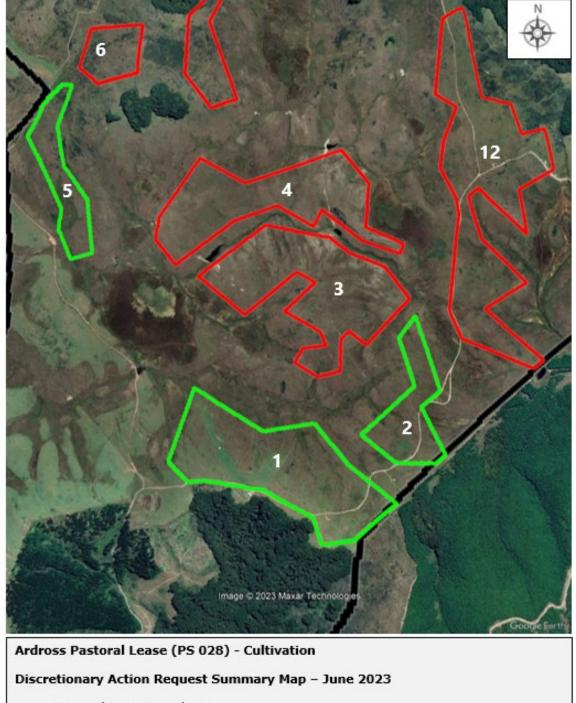
Operational Area – Cultivation

1. Topographical map showing the areas approved and declined for cultivation on Ardross Station.





Google Earth image showing the areas approved and declined for cultivation on Ardross Station.



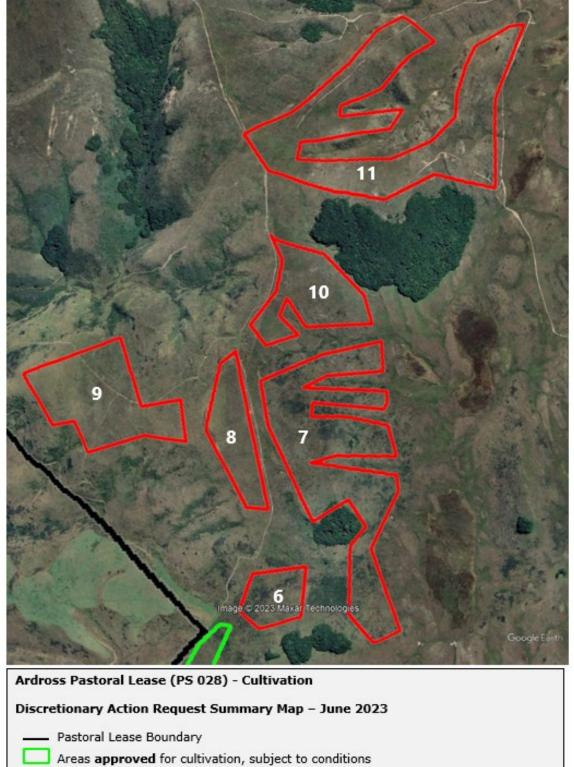
Sites 1, 2, 3, 4, 5, 6 and 12

Pastoral Lease Boundary

Areas approved for cultivation, subject to conditions

Areas declined for cultivation

Sites 6, 7, 8, 9, 10 and 11



Areas declined for cultivation