

Crown Pastoral Land Tenure Review

Lease name: THE LARCHES

Lease number: PO 254

Public Submissions

- Part 7

These submissions were received as a result of the public advertising of the Preliminary Proposal for Tenure Review.

November

80

RELEASED UNDER THE OFFICIAL INFORMATION ACT A well preserved stand of kanuka

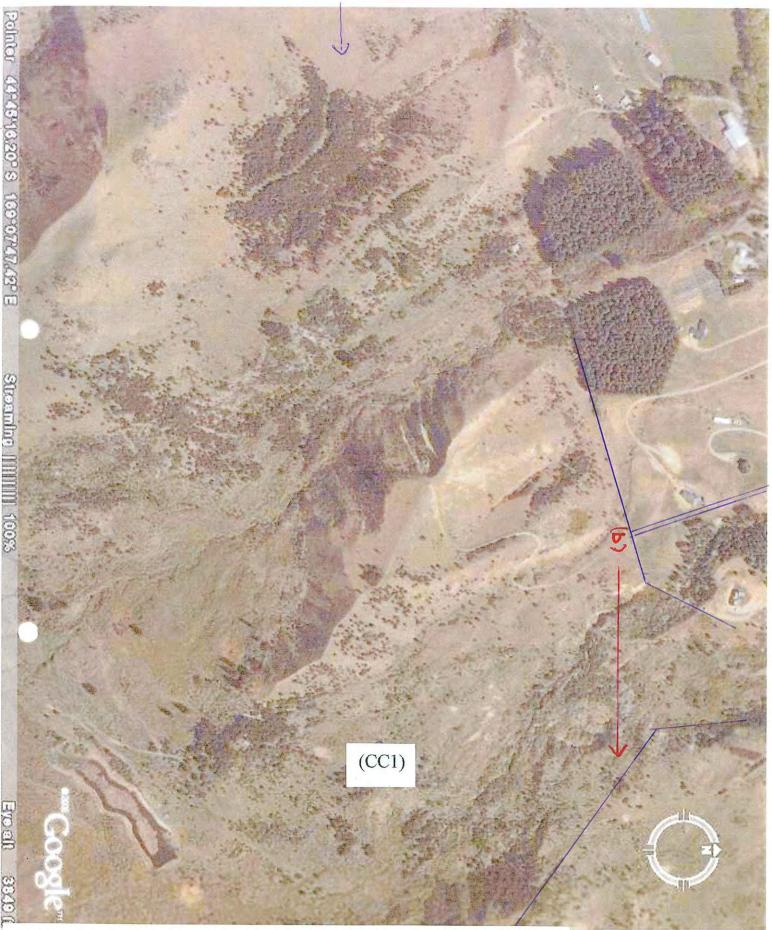


Photo # 1. This aerial photo shows the legal road coming up from Mt Barker Road to point (b) on the designation map. It also shows the only sensible route across the gulch to reach the boundary fence. The proposed route following the fence around the bottom of the gulch is not at all reasonable. Also there is very little room on the proposed 10m easement between the fence and the gulch. However it will require a cutting to be made to get into and out of the gulch, but if machinery is being used to form a track up the boundary fence on the 150m strip this should be no problem. (See also the




Photo # 2. This aerial photo shows most of (CC1) which in the proposal is to be covenanted to protect the woody vegetation. It also shows much other woody vegetation further to the south of (CC1)




Photo # (3) A very old kanuka - could be up to 80 or more year sold




Photo # (4) Younger kanuka plants




Photo # (5) Shows a larger stand of kanuka south of CC1 also well worthy of protection



Photo # (6) Shows short tussock grasslands on lee side of lower spurs

