

Crown Pastoral Land Tenure Review

Lease name : THE LARCHES

Lease number: P0 254

Substantive Proposal

- Part 1

The report attached is released under the Official Information Act 1982.

October

11

EXECUTION COF

6a .

68

PROPOSAL FOR REVIEW OF CROWN LAND

Under Part 2 of the Crown Pastoral Land Act 1998

Date: 9 June 2011

Parties

Holder: Leslie James William Stewart and Roger Norman Macassey as to a 1/3 share and James Peter Robertson, Polson Higgs Nominees 2006 Limited and GCA Legal Trustee 2005 Limited as to a 2/3 share.

C/- Roger Macassey Gallaway Cook Allan P O Box 143 Dunedin

Commissioner of Crown Lands:

C/- Opus International Consultants Limited Private Bag 1913 Dunedin Attention Dave Payton

The Land

Lease:The Larches (Po 254)Legal Description:Part Run 505C, Section 7 SO 300466 and Sections 2 and
3 SO 335850Area:1833.0166 hectaresCertificate of Title/Unique Identifier:OTA2/1229

Summary of Designations

Under this Proposal, the Land is designated as follows:

- (a) The Crown Land (shown edged in pink on the Plan) is to be restored to, or retained by, the Crown as set out in Schedules One and Two; and
- (b) The Freehold Land (shown edged in green on the Plan) is to be disposed by freehold disposal to the Holder as set out in Schedule Three.

RELEASED UNDER THE OPFICIAL INFORMATION ACT

1 The Plan

2 Conditions

2.1 This Proposal, and any agreement arising therefrom, is subject to the conditions contained in Schedule Four (if any).

3 Settlement

- 3.1 Unless otherwise agreed by the parties, the Settlement Date for the disposal of the Freehold Land to the Holder by freehold disposal will be the day that is TEN (10) working days following the day on which Land Information New Zealand notifies the Commissioner that the Final Plan and a copy of this Proposal are registered in accordance with the Act.
- 3.2 The Freehold Land will be disposed of to the Holder under the Land Act 1948.
- 3.3 Notwithstanding anything to the contrary, if, as at the Settlement Date (as determined pursuant to clause 3.1), the rent payable under the Lease is subject to a Rent Review, then the Commissioner may elect to:

(a) settle on the Settlement Date on the basis that the Commissioner may retain from the Commissioner's Payment an amount which the Commissioner, acting reasonably, estimates will be payable by the Holder to the Commissioner following agreement or determination of the Rent Review ("the Retention"). The Retention shall be held by the Crown Law Office in an on-call, interest-bearing trust account in the joint names of the parties for their respective rights and interests. Upon agreement or determination of the Rent Review, the Commissioner shall calculate the rent shortfall payable by the Holder to the Commissioner in respect of the period from the effective date of the Rent Review to the Settlement Date, both dates inclusive ("the Shortfall").If:

(i) the Shortfall is less than the Retention and the net interest earned thereon, the balance shall be paid by the Commissioner to the Holder within TEN (10) working days; or

(ii) the Shortfall is more than the Retention and the net interest earned thereon, the balance shall be paid by the Holder to the Commissioner within TEN (10) working days;

or

(b) defer the Settlement Date until TEN (10) working days after the rent payable as a consequence of the Rent Review:

(i) has been agreed or determined; and

(ii) is not and will not be subject to any appeal, rehearing or other proceedings.

4 Holder's Payment

- 4.1 By 3.00 p.m. on the Settlement Date, the Holder must pay the Holder's Payment and all other money payable to the Commissioner or the duly appointed agent of the Commissioner by bank cheque without set-off or deduction of any kind in accordance with the settlement requirements of the Commissioner.
- 4.2 If the Holder fails to pay the Holder's Payment or any part of it or any other money to the Commissioner or to the duly appointed agent of the Commissioner on the Settlement Date clause 19 will apply.

5 Commissioner's Payment

- 5.1 The Commissioner shall pay the Commissioner's Payment to the Holder on the Settlement Date.
- 5.2 No interest shall be payable to the Holder by the Commissioner in respect of the Commissioner's Payment, including (without limitation) for the period from the Vesting Date to the Settlement Date.

6 Vesting of Crown Land

6.1 The Crown Land will vest in the Crown on the Vesting Date.

7 Issue of Certificate of Title

- 7.1 Notwithstanding any other provision in this Proposal, the Commissioner will not request that the Surveyor-General issue a certificate to the Registrar pursuant to section 116 of the Land Act 1948 (to enable a certificate of title to issue for the Freehold Land) unless and until:
 - (a) the Commissioner has received the Holder's Payment from the Holder under clause 4, and all other money payable by the Holder under this Proposal and the Notice;
 - (b) the Holder has provided to the Commissioner duplicate copies of the certificate of title relating to the Lease (if any) and/or the Lease if requested by the Commissioner;
 - (c) the Holder has signed and returned to the Commissioner all documents required by the Commissioner to be signed by the Holder to give effect to this Proposal (including, without limitation, any permit, covenant, easement and/or any other document); and
 - (d) the Holder has procured a registrable discharge of any Mortgage and provided this to the Commissioner together with any new mortgage documents to be registered against the Freehold Land.

8 Registration of Documents

8.1 Subject to clause 7, the Commissioner will lodge all documents necessary to give effect to this Proposal (including, without limitation any easement, covenant, discharge of mortgage, and/or duplicate copy of the Lease) and any new mortgage documents to be registered against the certificate of title to be issued for the Freehold Land so that the certificate of title for the Freehold Land will issue subject to the encumbrances provided in this Proposal. Any new mortgage will be registered after any other encumbrances such as any easements and/or covenants are registered.

9 Consents

- 9.1 The Holder must obtain the written consent to the Holder's acceptance of this Proposal from all persons having an interest in the Land (other than the Holder), including, but not limited to:
 - (a) any Mortgagee(s);
 - (b) any party entitled to the benefit of a land improvement agreement registered against the Lease and/or the Land; and
 - (c) any other person that the Commissioner reasonably believes has an interest in the Land or who the Holder reasonably believes has an interest in the Land, whether registered or not.
- 9.2 The consents required under clause 9.1 must be in a form acceptable to the Commissioner in all respects and be returned to the Commissioner with this Proposal on its acceptance by the Holder. Examples of the form of consents required under clause 9.1 are set out in Appendix 1.
- 9.3 The Holder must also obtain, and provide to the Commissioner if requested, all consents necessary for the Holder to accept this Proposal including (without limitation) any:
 - (a) corporate and/or trustee consents; and

- (b) consent required under the Overseas Investment Act 2005 and the Overseas Investment Regulations 2005.
- 9.4 The Holder will procure the Mortgagee to execute a registrable discharge of the Mortgage and, if required by the Mortgagee, the Holder will execute registrable new mortgage documents and forward these to the Commissioner to be registered as set out in clause 8.
- 9.5 If required by the Mortgagee, the Commissioner will provide an undertaking that, subject to the provisions of clause 7 being satisfied, the Commissioner will register the discharge of the Mortgage and register any new mortgage against the certificate of title for Freehold Land at the same time as the certificate of title for the Freehold Land issues.

10 Continuation of Lease

- 10.1 The Lease will remain in full force and effect until a certificate of title issues for the Freehold Land. Notwithstanding when Settlement Date occurs, until a certificate of title issues for the Freehold Land the Holder will duly and punctually comply with all obligations on its part under the Lease (other than as set out at clause 12.1 (b)) and the Lease will remain in full force and effect.
- 10.2 From the date that a certificate of title is issued for the Freehold Land the Lease is deemed to be surrendered and, subject to clause 10.3, the Commissioner releases and discharges the Holder from the performance and observance of all covenants, conditions and obligations under the Lease.
- 10.3 The release and discharge in clause 10.2:
 - (a) Is without prejudice to the rights, remedies and powers of the Commissioner contained in the Lease (except as varied in accordance with clause 12.1(b)); and
 - (b) will not release or discharge the Holder from any liability under the Lease,

arising prior to the date that the certificate of title for the Freehold Land is issued, under any statute or by any reason where such liability is due to the fault of the Holder.

10.4 As from the Vesting Date, the Holder will not have any estate, right or claim against any of the land, improvements, fencing, buildings, structures, fixtures, fittings or chattels on the Crown Land (subject to the provisions of any permit, easement, concession, other encumbrance or document provided under this Proposal). The Holder will not be entitled to any compensation for any of its improvements, fencing, buildings, structures, fixtures, fittings or chattels which are on the Crown Land as at the Vesting Date.

11 Fencing and Construction Works

- 11.1 If the Holder has accepted this Proposal and that acceptance has taken effect pursuant to the Act, the Commissioner will, subject to clauses 11.2 and 14.4, erect at the Commissioner's cost new fencing:
 - (a) approximately along the line marked "New Fencing Line" on the Plan; and
 - (b) to the specifications in Appendix 3;

("the Fencing").

- 11.2 If the Fencing requires a resource consent or any other consent from any local or territorial authority ("the Fencing Consent"), the following provisions shall apply:
 - (a) The Commissioner shall use reasonable endeavours to obtain the Fencing Consent within 6 months of this Proposal taking effect pursuant to the Act.
 - (b) If the Fencing Consent:
 - (i) is not obtained within 6 months of this Proposal taking effect pursuant to the Act; and/or

(ii) is obtained on terms which are not satisfactory to the Commissioner in all respects;

the Commissioner may, acting reasonably, elect to do any one or more of the following:

- (iii) erect the Fencing in a position different from that shown on the Plan;
- (iv) erect the Fencing over a shorter distance than that shown on the Plan; or
- (v) erect the Fencing to specifications different from those in Appendix 3.
- 11.3 If the Commissioner has not completed the Fencing by the Settlement Date, the Holder agrees that the Commissioner may register a covenant, on terms entirely satisfactory to the Commissioner (in the Commissioner's sole discretion), over the Freehold Land to enable the Commissioner to complete the Fencing. The Holder will do all things necessary (including signing any document) to enable the Commissioner to register such a covenant.
- 11.4 The ongoing maintenance of the Fencing referred to in clauses 11.1 and 11.2 will be subject to the terms of the Fencing Act 1978.
- 11.5 If the Holder has accepted this Proposal and that acceptance has taken effect pursuant to the Act, [the Commissioner] [the Holder] [both parties] will, subject to clause 11.6, undertake the construction works set out in Appendix 3 on the terms and conditions set out in Appendix 3 ("the Construction Works").
- 11.6 If any Construction Works for which the Commissioner is liable, or jointly liable with the Holder, require a resource consent or any other consent from any local or territorial authority ("the Works Consent"), the following provisions shall apply:
 - (a) The Commissioner shall use reasonable endeavours to obtain the Works Consent within 6 months of this Proposal taking effect pursuant to the Act.
 - (b) If the Works Consent:
 - (i) is not obtained within 6 months of this Proposal taking effect pursuant to the Act; and/or
 - (ii) is obtained on terms which are not satisfactory to the Commissioner in all respects;

the Commissioner may, acting reasonably, elect to vary the extent of the Construction Works in question and/or the terms and conditions upon which they are carried out.

12 Apportionments

- 12.1 Rent payable under the Lease in respect of the Freehold Land shall be apportioned as follows:
 - (a) Rent paid or payable will be apportioned on the Settlement Date as at the Settlement Date and either deducted from or added to (as the case may be) the amount required to settle.
 - (b) Notwithstanding that the Lease continues in effect until a certificate of title issues for the Freehold Land, the Holder shall not be required to pay any rent under the Lease for the Freehold Land from the Settlement Date.
- 12.2 Rent paid or payable under the Lease for the Crown Land will be apportioned on the Settlement Date as at the Vesting Date and either deducted from or added to (as the case may be) the amount required to settle.
- 12.3 All rates, levies, and all other incomings and outgoings and other charges receivable from or charged upon the Freehold Land will, unless otherwise agreed by the parties, be apportioned on the Settlement Date as at the Settlement Date.

- 12.4 All rates, levies and all other incomings and outgoings and other charges receivable from or charged upon the Crown Land will be apportioned on the Settlement Date as at the Vesting Date and either deducted from or added to (as the case may be) the amount required to settle.
- 12.5 Following the date that a certificate of title issues for the Freehold Land, the Commissioner will undertake a final apportionment and either the Commissioner will pay to the Holder, or the Holder will pay to the Commissioner, any additional amounts due because of any payments made or received by one party on behalf of the other for the period from the Settlement Date to the date on which a new certificate of title issues for the Freehold Land.

13 Risk

- 13.1 On and with effect from the Unconditional Date all risk of any nature in respect of the Freehold Land will pass from the Commissioner to the Holder. For the avoidance of doubt, the Holder's current risk in respect of matters arising under the Lease, including, without limitation, the Holder's risk in respect of all improvements, buildings, fencing, fixtures, fittings and chattels, will continue to remain with the Holder until the Lease is deemed to be surrendered under clause 10.2.
- 13.2 The Holder will be required to comply with its settlement obligations under this Proposal irrespective of any damage to, or destruction of, the Freehold Land prior to the Settlement Date.

14 Survey

- 14.1 All areas of the Land forming part of this Proposal and delineated on the Plan are approximate and subject to preparation of the Final Plan. The measurements of the areas may therefore alter on the Final Plan.
- 14.2 No error, misdescription or amendment of any part of the Land will annul, vary, or derogate from this Proposal, or the Holder's acceptance of this Proposal.
- 14.3 For the avoidance of doubt, the Holder will not be entitled to cancel or withdraw its acceptance of this Proposal, nor will the Holder, or any successor in title of the Holder or any party with an interest in the Land, be entitled to payment of any compensation, should any area of the Land on the Final Plan have a different measurement to the area specified in this Proposal.
- 14.4 The Commissioner does not warrant that any existing fence is erected on, or that any new fence to be erected will be on, any boundaries of the Land or any part of the Land as outlined on the Plan or the Final Plan.

15 Holder's Acknowledgements

- 15.1 If the Holder accepts this Proposal and that acceptance takes effect under the Act, the Holder acknowledges that:
 - (a) it is obtaining the freehold interest in the Freehold Land:
 - (i) "as is", solely in reliance on its own investigations and judgement; and
 - (ii) not in reliance on any representation or warranty made by the Commissioner, its employees, agents or any other person or persons directly or indirectly associated with the Commissioner;
 - (b) the Holder has carried out all inspections of the Freehold Land which the Holder considers necessary to satisfy itself as to all matters relating to the Freehold Land;
 - (c) the Holder, at its cost, is entirely responsible for all work to ensure that the Freehold Land complies with all applicable laws including (without limitation):
 - (i) the Resource Management Act 1991 and the Resource Management Amendment Act 2005; and
 - (ii) any rule in any plan, resource consent or other requirement issued under the Resource Management Act 1991, and
 - (iii) the Building Act 2004 and the Building Amendment Act 2009; and

the Holder hereby indemnifies and will indemnify the Commissioner against all losses, damages and expenses incurred by the Commissioner and against all claims made against the Commissioner in respect of any work or costs for which the Holder is liable under this clause 15;

- (d) nothing in this Proposal is affected by, and the Commissioner has no liability of any nature in respect of, the existence or terms of any leases, licences or other occupation rights of any nature (if any) granted by the Holder in respect of the Land; and
- (e) the Holder has no claim (and will not have any claim) whatsoever against the Crown and/or Commissioner in relation to the Tenure Review and/or this Proposal, including (without limitation) any claim for any misrepresentation or for any loss or damage suffered whether in contract, tort (including negligence) or otherwise.

16 No Representations or Warranties by the Commissioner

- 16.1 The Commissioner gives no representations or warranties of any nature in respect of the Freehold Land. Without limitation, the Commissioner does not warrant:
 - (a) the accuracy of any matter in the Notice or this Proposal or in any notice, or any correspondence or other information provided to the Holder by the Commissioner or by any agent, contractor or employee of the Commissioner; or
 - (b) that the Freehold Land is or will remain suitable for the Holder's use; or
 - (c) that the Freehold Land complies with all or any statutory, territorial authority or any other legal requirements affecting or relevant to the Freehold Land.

17 Acceptance

- 17.1 The Holder's acceptance of this Proposal is irrevocable and constitutes a binding agreement between the Commissioner and the Holder.
- 17.2 If the Commissioner does not receive an acceptance to this Proposal from the Holder within three (3) months of putting it (in its substantive form) to the Holder, the Holder is deemed to have rejected this Proposal.

18 Solicitors Certificate

- 18.1 The Holder must procure the Holder's solicitors to provide the Commissioner with a solicitor's certificate (in a form satisfactory to the Commissioner, in its reasonable opinion) relating to such matters as the Holder's execution of this Proposal and the Holder's execution of any documents required to give effect to this Proposal (including, without limitation any easement, protective mechanism and/or concession). An example of the form of solicitors certificate required is set out at Appendix 2.
- 18.2 The Holder must return the completed solicitor's certificate to the Commissioner with this Proposal on its acceptance by the Holder.

19 Default

- 19.1 If from any cause whatever (except the default of the Commissioner) all or any part of the Holder's Payment or any other money payable by the Holder to the Commissioner is not paid on the due date the Holder will pay to the Commissioner interest at the Default Rate on the part of the Holder's Payment or any other money payable by the Holder to the Commissioner so unpaid from the due date until the date of actual payment in full.
- 19.2 The Commissioner's rights under this clause 19 are without prejudice to any other rights or remedies available to the Commissioner at law or in equity.

20 Goods and Services Tax

The transaction is zero rated for GST.

21	Lowest price
21.1	The Holder's Consideration does not include any capitalised interest and the parties agree that the "lowest price" for the purposes of valuing the Freehold Land under section EW 32(3) of the Income Tax Act 2007 is equal to the Holder's Consideration.
21.2	The Commissioner's Consideration does not include any capitalised interest and the parties agree that the "lowest price" for the purposes of valuing the Crown Land under section EW 32(3) of the Income Tax Act 2007 is equal to the Commissioner's Consideration.
22	Costs
22.1	The Commissioner will meet the costs of the survey (if any) of the Land, including all designation areas, the Final Plan and for a certificate of title to issue for the Freehold Land.

22.2 The Holder is responsible for all costs the Holder incurs in respect of and incidental to the Tenure Review. In particular, but without limitation, the Holder shall bear all its costs in relation to the review of all documentation forming part of the Tenure Review (including this Proposal), and all professional advice provided to or sought by the Holder.

23 No nomination or assignment

23.1 The Holder is not entitled to, and is expressly prohibited from, nominating another person to perform the Holder's obligations under this Proposal or assigning to another person the Holder's interest (or any part) under this Proposal.

24 Recreation Permit

24.1 Immediately on the registration of the Final Plan and a copy of the proposal to which it relates over the Land and pursuant to s64 of the Act, any recreation permit granted over the Land shall be determined.

25 Consents for Activities

25.1 If the Holder has been granted a consent by the Commissioner to do an activity on the land under sections 15 or 16 of the Act, and the area over which the consent is exercised is designated in the proposal as Crown Land then the Holder agrees to act in good faith whilst exercising the terms of consent and not damage or destroy the Crown Land or anything thereon.

26 General

- 26.1 This Proposal and the Notice:
 - (a) constitute the entire understanding and agreement between the Commissioner, the Crown and the Holder in relation to the Tenure Review; and
 - (b) supersede and extinguish all prior agreements and understandings between the Crown, the Commissioner and the Holder relating to the Tenure Review.
- 26.2 Each provision of this Proposal will continue in full force and effect to the extent that it is not fully performed at the Settlement Date.
- 26.3 The Holder must comply with the Commissioner's requirements for the implementation and settlement of the Tenure Review contemplated by this Proposal.
- 26.4 The Commissioner and the Holder will sign and execute all deeds, agreements, schedules and other documents and do all acts and things as may be reasonably required by the other to effectively carry out and give effect to the terms and intentions of this Proposal.
- 26.5 This Proposal is governed by, and must be construed under, the laws of New Zealand and the Commissioner and the Holder irrevocably submit to the jurisdiction of the New Zealand courts or other New Zealand system of dispute resolution.

- 26.6 The illegality, invalidity or unenforceability of any provision in this Proposal will not affect the legality, validity or enforceability of any other provision.
- 26.7 In relation to notices and other communications under this Proposal:
 - (a) each notice or other communication is to be in writing, and sent by facsimile, personal delivery or by post to the addressee at the facsimile number or address, and marked for the attention of the person or office holder (if any), from time to time designated for that purpose by the addressee to the other party. Other than the address to which the Holder is to send its acceptance of this Proposal (which the Commissioner will specifically notify the Holder of) the address, person or office holder (if any) for each party is shown on the front page of this Proposal;
 - (b) no communication is to be effective until received. A communication will be deemed to be received by the addressee:
 - in the case of a facsimile, on the working day on which it is despatched or, if despatched after 5.00 p.m. on a working day or, if despatched on a nonworking day, on the next working day after the date of dispatch;
 - (ii) in the case of personal delivery (including, but not limited to, courier by a duly authorised agent of the person sending the communication), on the working day on which it is delivered, or if delivery is not made on a working day, on the next working day after the date of delivery; and
 - (iii) in the case of a letter, on the fifth working day after mailing (postage paid).

27 Interpretation

27.1 Definitions

In this Proposal unless the context otherwise requires:

Act means the Crown Pastoral Land Act 1998;

Commissioner means the Commissioner of Crown Lands appointed under section 24AA of the Land Act 1948;

Commissioner's Consideration means the amount payable by the Commissioner to the Holder by equality of exchange for the surrender of the leasehold interest in the Lease in relation to the Crown Land, as specified in the Notice;

Commissioner's GST Date means the earlier of Settlement Date or the fifth working day before the day on which the Commissioner is due to pay to the Inland Revenue Department all GST payable by the Commissioner in respect of the supply made under this Proposal;

Commissioner's Payment means the balance of the Commissioner's Consideration payable by the Commissioner to the Holder by equality of exchange for the Crown Land, as specified in the Notice (if any);

Crown Land means the land (including any improvements) set out in Schedule One and the land (including any improvements) set out in Schedule Two (if any);

Default GST means any additional GST, penalty or other sum levied against either the Commissioner or the Holder under the Goods and Services Tax Act 1985 or the Tax Administration Act 1994 by reason of either the Commissioner or the Holder failing to pay GST as required by this Proposal. It does not include any sum levied against the Commissioner or the Holder by reason of a default by the Commissioner after payment of GST to the Commissioner by the Holder or by reason of a default by the Holder after payment of GST to the Holder by the Commissioner;

Default Rate means the rate of 11 per cent per annum;

Fencing means any stock proof farm fence.

Fencing Consent means any and all consents required for fencing under the Resource Management Act 1991.

(

Final Plan means the final plan for the Land prepared and submitted by the Commissioner to the Surveyor-General under sections 62(4)(c) and (d) of the Act;

Freehold Land means the land set out in Schedule Three;

GST means all goods and services tax payable by the Commissioner or the Holder under the Goods and Services Tax Act 1985 in respect of their respective supplies evidenced by this Proposal;

Holder means holder shown on the front page of this Proposal (being the lessee under the Lease);

Holder's Consideration means the amount payable by the Holder to the Commissioner by equality of exchange for the freehold of the Freehold Land, as specified in the Notice;

Holder's Payment means the balance of the Holder's Consideration payable by the Holder to the Commissioner by equality of exchange for the freehold of the Freehold Land, as specified in the Notice (if any);

Land means the land subject to the Tenure Review identified on the front page of this Proposal;

Lease means the lease described on the front page of this Proposal;

Mortgage means any mortgage (registered or unregistered) over the Land;

Mortgagee means the holder of any Mortgage;

Notice means the notice to the Holder setting out:

- (a) the Holder's Consideration;
- (b) the Commissioner's Consideration; and
- (c) the Holder's Payment or the Commissioner's Payment (as the case may be);

which includes amounts proposed to be paid by way of equality of exchange and accompanies this Proposal, but is not part of this Proposal;

Plan means the plan of the Land showing all designations on page 2 of this Proposal;

Registrar means the Registrar-General of Lands appointed pursuant to section 4 of the Land Transfer Act 1952;

Rent Review means the process for determination of the rent payable under the Lease as set out in sections 6 - 8 of the Act;

Settlement Date means the settlement date defined in clause 3.1;

Surveyor-General means the Surveyor-General appointed under section 5 of the Cadastral Survey Act 2002;

Tenure Review means the tenure review of the Land being undertaken by the Commissioner under the Act;

Unconditional Date means the date that the Commissioner receives from the Holder an executed copy of this Proposal signed by the Holder containing the signed consents of all persons having an interest in the Land to the Holder's acceptance of this Proposal which results in the acceptance taking effect under the Act;

Vesting Date means the date on which the Crown Land vests in the Crown pursuant to the Act;

Working day means a day that is not a Saturday, a Sunday, Waitangi Day, Good Friday, Easter Monday, Anzac Day, the Sovereign's birthday, Labour Day, or a day during the period commencing on any Christmas Day and ending with the 15th day of the following January or a day which is a provincial holiday in the place where the obligation is to be performed.

Works Consent means any and all consents required under the Resource Management Act 1991 and the Resource Management Amendment Act 2005; and/or the Building Act 2004.

27.2 Construction of certain references

In this Proposal, unless inconsistent with the context:

- (a) a reference to a certificate of title includes a reference to a computer register;
- (b) words importing a gender include all genders;
- (c) reference to a statute includes reference to all enactments that amend or are passed in substitution for the relevant statute and to all regulations relating to that statute;
- (d) words in the singular include the plural and vice versa;
- (e) reference to a month means a calendar month;
- (f) reference to a person means an individual, a body corporate, an association of persons (whether corporate or not), a trust or a state or agency of a state (in each case, whether or not having separate legal personality);
- (g) references to sections, clauses, sub-clauses, parts, annexures, attachments, appendices, schedules, paragraphs and sub-paragraphs are references to such as they appear in this Proposal and form part of this Proposal;
- (h) headings are included for ease of reference only and will not affect the construction or interpretation of this Proposal;
- (i) all monetary amounts are expressed in New Zealand currency;
- (j) references to obligations includes reference to covenants, undertakings, warranties and, generally, obligations or liabilities of any nature properly arising whether directly or indirectly, under or in respect of the relevant contract, agreement or arrangement;
- (k) all references to times are references to times in New Zealand;
- (I) if the Holder comprises more than one person, each of those persons' obligations, as Holder, will be both joint and several.

Schedule One: Provisions relating to the Schedule One Land

1 Details of Designation

Under this Proposal the land shown marked in pink and labelled CA1 on the Plan, being 857.6166 hectares (approximately) is designated as land to be restored to or retained in full Crown ownership and control as conservation area.

2 Schedule One improvements

Not applicable

Schedule Two: Provisions relating to the Schedule Two Land

1 Details of designation

- 1.1 Under this Proposal the land shown marked in pink and labelled CA2 on the Plan, being 15.4000 hectares (approximately) is designated as land to be restored to or retained in Crown control as conservation area subject to:
 - (a) the granting of the easement concession shown as dashed green line and labelled d-e on the Plan and substantially as set out in Appendix 4.

2 Information Concerning Proposed Concession

1. Description of proposed activity(s) s39(a):

Farm access along a 20 metre wide strip on the northern boundary of proposed conservation area CA2. The easement allows for the droving of sheep with or without farm dogs, motor vehicles or ATVs along an open grassy corridor adjacent to a boundary fence. The route provides a direct link to proposed freehold land above the conservation area. The route will be of particular use when adjacent paddocks are planted in crops and vulnerable to damage.

 Description of place(s) where proposed activity to be carried out and proposed status s.39(b):

The easement area comprises an open grassy corridor adjacent to the conservation area boundary. The route does not traverse wooded areas which comprise much of the conservation area and are the primary reason for its creation. Proposed status for the areas is "existing pastoral lease to become conservation area."

 Description of potential effects of proposed activity and any actions proposed to avoid, mitigate or remedy any adverse effect, s.39(c) noting the requirements of s.51(3)(a) and s.51(2)(d) CPLA:

The droving of sheep along the easement may lead to some minor grazing of native vegetation on the periphery of the conservation area. For much of the easement area the terrain drops off steeply and is inaccessible to stock. It is considered that the easement terms contain sufficient controls to avoid, mitigate or remedy any adverse effects. The easement contains clauses dealing with protection of the environment, interference with natural features, deposit of dangerous matter, obstruction of the public and restraint of use during periods when the easement area is vulnerable to damage.

DOC will regularly visit the area for a diverse range of activities including weed control and recreational management and will therefore be aware if the concession activity is having any negative effects.

Details of the proposed type of concession:

Concession (easement) under Section 17Q Conservation Act 1987.

5. Proposed duration of concession and reasons for proposed duration s.39(e):

Proposed duration: 10 years.

Reasons for proposed duration:

The easement is not absolutely essential to the ongoing management of the proposed freehold. The relatively short 10 year term will allow the Minister to assess any impacts on the values and factor this assessment into future decision making, should the holder apply for a

new easement upon expiry. It is also possible that future developments on the adjoining freehold will make this easement unnecessary in the long term.

6.

Relevant information about the proposed grantee including information relevant to the grantee's ability to carry out the proposed activity s.39(f).

Proposed grantee: James Peter Robertson, Leslie James William Stewart and Roger Norman Macassey.

Relevant information: The proposed concessionaire currently uses the route over which the easement is proposed. No negative effects associated with the activity have been noted. DOC has a good working relationship with the proposed concessionaire.

Schedule Three: Provisions relating to the Schedule Three Land

1	Details of designation Under this Proposal the land shown marked in green on the Plan, being 960 hectares (approximately) is designated as land to be disposed of by freehold disposal to the Holder subject to:						
1.1							
	(a)	Part IVA of the Conservation Act 1987;					
	(b)	Section 11 of the Crown Minerals Act 1991;					
	(c)	the public access easement marked as c-i-h on the Plan and substantially as set out in Appendix 5; and					
	(d)	the public access easement marked as a-a1, a-b, c-d & e-f-g on the Plan and substantially as set out in Appendix 6, and					
	(e)	the conservation management easement marked as k-k1-k2, k1-f, a-a1, a-b, c-d & e-f- g on the Plan and substantially as set out in Appendix 7, and					
	(f)	the covenant (shown on the Plan in yellow and labelled CC1) substantially as set out in Appendix 8, and					
	(g)	the covenant (shown on the Plan in yellow and labelled CC2) substantially as set out in Appendix 9, and					
	(h)	the continuation of the easement contained in transfer 919961.6 (Otago Registry OTA2/1229), substantially as set out in Appendix 10, and					
	(i)	the continuation of the easement contained in transfer 919961.5 (Otago Registry OT18A/380) substantially as set out in Appendix 11, and					
	(j)	the continuation of the easement contained in transfer 6827967.1 (Otago Registry OTA2/1229) substantially as set out in Appendix 12, and					
	(k)	the continuation of the Water Race Licence contained in transfer 919546 (Otago Registry OTA2/1229) substantially as set out in Appendix 13, and					
	(I)	the continuation of the Water Race Licence contained in transfer 970285.1 (Otago Registry OTA2/1229) substantially as set out in Appendix 14, and					
	(m)	the continuation in force of an unregistered consented water take (consent No 96552 and 96553) to Acernus Investments Limited substantially as set out in Appendix 15, and					
	(n)	the continuation in force of an unregistered consented water takes (consent No 97129 & 97635)to Criffel Deer Farm Limited and to Mt Barker Limited substantially as set out in Appendix 16, and					
	(0)	the continuation in force of an unregistered consented water take (consent No 97199_VI) to P D Gordon, Cardrona Water Limited, J S Blennerhassett and Plantation Property Limited, substantially as set out in Appendix 17, and					

- (p) the continuation in force of an unregistered consented water take (consent No 2000.317) to James Peter Robertson substantially as set out in Appendix 18, and
- (q) the continuation in force of an unregistered consented water take (consent No 98494) to J P Robertson & Trust substantially as set out in Appendix 19, and
- (r) the continuation in force of an unregistered consented water take (consent No 98495) to J P Robertson & Trust substantially as set out in Appendix 20, and
- (s) the continuation in force of an unregistered consent to construct a bore for accessing ground water (consent No 2010.234) to Leslie James William Stewart, Roger Norman Macassey, James Peter Robertson, Polson Higgs Nominees 2006 Limited and GCA Legal Trustees 2005 Limited as Trustees of the Robertson Family Trust substantially as set out in Appendix 21.
- (t) the continuation in force of an existing registered easement granted to Aurora Energy Limited for the purposes of conveying electricity shown as area B on DP 358770 substantially as set out in Appendix 22.

Schedule Four: Conditions

 The liability of Leslie James William Stewart and Roger Norman Macassey under this Proposal is limited to the assets which are for the time being in their hands or under their control as trustees of the J P Robertson Trust (formed by deed dated 14 April 1967) and the liability of Polson Higgs Nominees 2006 Limited and GCA Legal Trustee 2005 Limited shall be similarly limited to the assets of the Larches Trust (formed by deed dated 28 February 2006).

(

Appendix 1: Consents – Example of Mortgagee Consent

] as Mortgagee under Mortgage [

] ("the Mortgage"), hereby:

- (a) consents to acceptance of the Proposal dated [] ("the Proposal") by [the Holder] ("the Holder") pursuant to the Crown Pastoral Land Act 1998 and agrees and consents to the registration of the documents affecting the Freehold Land referenced in the Proposal prior to the registration of any new mortgage to be granted in its favour over the Freehold Land; and
- (b) agrees to sign and execute all deeds, agreements, schedules and other documents and do all acts and things as may be reasonably required by the Holder or the Commissioner to register a discharge of the Mortgage and any new mortgage over the Freehold Land.

Dated:

I

SIGNED by [])	
in the presence of:)	

Witness Signature:

Witness Name:						
Occupation:						
Address:						

Appendix 1: Consents (continued) - Example of "Other" Consent

[], being the party entitled to the benefit of [] registered against Lease [], hereby consents to the acceptance of the Proposal dated [] by [the Holder] pursuant to the Crown Pastoral Land Act 1998.

Dated:

SIGNED for and on behalf of		.)	
[in the presence of:])	
)	

Witness Signature:

Witness Name: Occupation: Address:

Appendix 2: Example of Solicitors Certificate

Certifications

- I hereby certify as follows:
- 1. [[insert name of Holder] ("the Holder") is a duly incorporated company under the Companies Act 1993. The Holder's entry into and performance of its obligations under the Proposal dated [

] ("the Proposal") have been duly authorised by the directors and, if required, by the shareholders of the Holder. The Holder has executed the Proposal in accordance with its constitution.] **OR**

The entry into the Proposal dated [] ("the Proposal") by [insert name of Holder] ("the Holder") and performance of the Holder's obligations under the Proposal have been duly authorised by the trustees of the [insert name of trust] in accordance with its trust deed *OR*

[[insert name of Holder] ("the Holder") has delegated responsibility for signing the Proposal on its behalf to an attorney in accordance with its constitution. The attorney of the Holder has properly executed the Proposal in accordance with this power of attorney and in accordance with the Holder's constitution and a certificate of non-revocation is enclosed.]

- 2. The consent of each person that has an interest (registered or unregistered) in the Land (as that term is defined in the Proposal), to the Holder's acceptance of the Proposal has been obtained and included in the copy of the Proposal, signed by the Holder, that has been provided to the Commissioner.
- 3. [No consent, licence, approval or authorisation by any court, regulatory authority or governmental agency is required to enable the Holder to accept the Proposal, perform the Holder's obligations under the Proposal and to acquire the freehold interest in the Land (as defined in the Proposal).] *OR*

[All necessary consents, licences, approvals and authorisations required to enable the Holder to accept the Proposal, perform its obligations under it and to acquire the freehold interest in the Land (as defined in the Proposal) have been obtained. Evidence of the consents, licences, approvals and authorisations are attached to this letter.]

Yours faithfully [signed by principal of law firm]

Appendix 3: Indicative Fencing and Construction Requirements

Fenceline

1. CA1 Boundary – Upgrade of existing fence

Length and location:

2000 metres (approximately) located along the line marked "T-U" on the Plan.

Type:

Existing standard sheep fence to be repaired and upgraded to the following standard:

Specification:

- 1. 7 plain wire flat standard fence.
- 2. Requires 1.5m Y-posts driven in at 9m spacings
- 3. Clipped firmly to wires or tied firmly to standards with 3.55mm wire
- 4. 1.8m x 25mm post or 1.65m t-irons at approx 50m spacings or high spots as necessary
 - Tiebacks repaired/replaced
 - · Floodgates replaced in creeks
 - · Wires restrained/replaced where necessary with same
 - · Wires tied down where necessary
- 5. Sections of fence require major upgradge. Those sections need the fence 'stood-up', strengthened, wires strained and replaced if necessary, to render the fence to a similar standard as the remainder of the fence line.

Gates:

- 1. A netting Taranaki style gate required for fence end at point "U".
- 2. Gateway on farm track (point "g") to be swung and requires replacing existing strainers with 2.1m x 175m Strainers, tied down or footed.

2. CA2 Boundary – New fence

Length and location:

1280 metres (approximately) located along the line marked "X-Y" on the Plan.

Type:

7 wire post and Y - post sheep fence to be constructed to the following standard:

Specification:

- 1. 7 wire post & Y- post
- 2. 1.65m y-post @ 6 per 20m (2kg/m min grade)
- 3. 1.8m x 125mm wooden post @ 20m spacing or less as necessary on high points
- 4. 1 x 4.00mm bottom wire
- 5. 6 x 2.5mm high tensile wires with top wire laced on with 3.55mm wire
- 6. 2.1m x 75mm strainers mainly with 2.4m x 175mm at gateways
- 7. 2.4m x 125mm stays
- 8. All wires tensioned with permanent type strainers to manufactures spec's. Max strain length 300m.
- 9. 50 x 4mm barbed staples
- 10. Tie backs acceptable on both sides of fence
- 11. Netting and battern type flood gates across creeks constructed and swung independent to fence
- 12. Line clearance by hand held tools only.
- 13. Some vegetation at each end of fence line through steep sided gullies with other minor scrub clearance along the line.

Gates:

- 1. 1 x 4.2m steel gate at 'X'
- 2. 2 x 3m steel gate at 'Y' (6m Double gate)

3. Car park fence extension

Length and location:

55 metres (approximately) located along the line marked "V-W" on the Plan.

Type:

Post and Y-post with 5 plain wires and 2 barbed wires on top.

Specification:

- 1. Fence to be extended using similar material and constructed to the same pattern as existing fence. i.e post and y-post at 3m intervals, with 5 plain wires and 2 barbed wires on top.
- 2. 2.4m x175mm timber strainers
- 3. 1.65m steel y-post

- 4. 2.4m x 125mm stays
- 5. 1.8m x 125mm posts
- 6. 2.5mm high tensile wire
- 7. All wires tensioned with permanent type wire strainers
- 8. Line clearance by hand held tools only.
- 9. Existing fence along roadside to remain.

Gate:

1. A new 4.2m steel gate installed and swung mid way along southern section of new fence section

Construction

Nil

(

Appendix 4: Form of Easement Concession to be Created (Shown as d-e on the Plan)

Concession number:

DATED _____

Between

MINISTER OF CONSERVATION ("the Grantor")

and

JAMES PETER ROBERTSON, LESLIE JAMES WILLIAM STEWART and ROGER NORMAN MACASSEY ("the Concessionaire")

EASEMENT CONCESSION UNDER CROWN PASTORAL LAND ACT 1998



Department of Conservation *Te Papa Atawhai*

WGNHO-118917 – Easement Concession – Version 4 15 July 2002 DOCDM-525182 Larches – Droving Easement.

7 January 2010

-1-

THIS DOCUMENT is made this day of

PARTIES:

1. **MINISTER OF CONSERVATION**, ("the Grantor")

2. JAMES PETER ROBERTSON, LESLIE JAMES WILLIAM STEWART and ROGER NORMAN MACASSEY, ("the Concessionaire")

BACKGROUND

- **A.** The land described in Item 1 of Schedule 1 as the Servient Land is a Conservation Area under the management of the Grantor.
- B. The land described in Item 2 of Schedule 1 as the Dominant Land is freehold land of the Concessionaire.
- C. Sections 66 and 68 of the Crown Pastoral Land Act 1998 authorise the Grantor to grant a Concession for a Concession Activity in a Conservation Area and a Reserve under section 17Q(1) of the Conservation Act 1987 or section 59A of the Reserves Act 1977 (whichever is relevant in the circumstances).
- **D.** The Concessionaire wishes to carry out the Concession Activity on the Easement Area subject to the terms and conditions of this Document.
- E. The Grantor has agreed to grant the Concessionaire an Easement appurtenant to the Dominant Land over that part of the Servient Land specified as the Easement Area.

OPERATIVE PARTS

TERMS AND CONDITIONS

1.0 DEFINITIONS AND INTERPRETATION

1.1 In this Document, unless the context otherwise requires:

"Background" means the matters referred to under the heading 'Background" on page 2 of this Document.

"Compensation" means the amount specified in Item 6 of Schedule 1 and required by the Grantor under section 53 of the Crown Pastoral Land Act 1988 and section 17X of the Conservation Act 1987 for the adverse effects of the Concession Activity on the Crown's or public's interest in the Easement Area.

"Concession" means a concession as defined in section 2 of the Conservation Act 1987.

"Concessionaire" means the registered proprietor for the time being of the Dominant Land and includes the Concessionaire's successors, assigns, executors, and administrators.

"Concession Activity" means the use of the Easement Area by the Concessionaire for purposes specified in Item 4 of Schedule 1.

"Conservation Area" has the same meaning as "Conservation area" in section 2 of the Conservation Act 1987.

"Director-General" means the Director-General of Conservation.

"Document" means this document and any subsequent amendments and all schedules, annexures, and plans attached to it.

WGNHO-118917 - Easement Concession - Version 4 15 July 2002 DOCDM-525182 Larches - Droving Easement.

7 January 2010

"Dominant Land" means the land specified in Item 2 of Schedule 1.

"Easement" means the Appurtenant Easement granted under this Document by the Grantor to the Concessionaire under section 17Q of the Conservation Act 1987 or section 59A of the Reserves Act 1977 (whichever is relevant in the circumstances).

"Easement Area" means that part of the Servient Land specified in Item 3 of Schedule 1.

"Reserve" has the same meaning as "reserve" in section 59A of the Reserves Act 1977.

"Servient Land" means a Conservation Area being the area more particularly described in Item 1 of Schedule 1.

"Structure" includes a bridge, a culvert, and a fence.

"Term" means the period of time specified in Item 5 of Schedule 1 during which this Document operates.

"Working Day" means the period between any one midnight and the next excluding Saturdays, Sundays and Statutory holidays in the place where the Concession Activity is being carried out.

- 1.2 In this Document unless the context otherwise requires:
 - (a) a reference to a party is a reference to a party to this Document;
 - (b) schedules and annexures form part of this Document and have effect accordingly;
 - (c) words appearing in this Document which also appear in Schedule 1 mean and include the details appearing after them in that Schedule;
 - (d) a provision of this Document to be performed by two or more persons binds those persons jointly and severally;
 - (e) words in a singular number include the plural and vice versa;
 - (f) words importing a gender include other genders;
 - (g) references to a statute or statutory provision, or order or regulation made under it, include that statute, provision, or regulation as amended, modified, re-enacted or replaced from time to time whether before or after the date of this Document;
 - (h) where the Grantor's consent or approval is expressly required under a provision of this Document, the Concessionaire must seek the consent or approval of the Grantor for each separate occasion it is required notwithstanding that the Grantor has granted consent or approval for a like purpose on a prior occasion.
- 1.3 Words used in the Background to this Document have the same meaning given to them in clause 1.1.

2.0 GRANT OF APPURTENANT EASEMENT

2.1 In exercise of the Grantor's powers under either section 66 or section 68 of the Crown Pastoral Land Act 1998 (whichever is relevant in the circumstances) the Grantor **GRANTS** to the Concessionaire an **EASEMENT APPURTENANT** to the Dominant Land under either section 17Q(1) of the Conservation Act 1987 or section 59A of the Reserves Act 1977 (whichever is relevant in the circumstances) to carry out the Concession Activity on the Easement Area subject to the terms and conditions contained in this Document.

3.0 TERM

3.1 The Easement is for the Term specified in Item 5 of Schedule 1.

4.0 COMPENSATION

- 4.1 The Concessionaire must pay to the Grantor in the manner specified by the Grantor the Compensation specified in Item 6 of Schedule 1.
- 4.2 Under section 53 of the Crown Pastoral Land Act 1998 the Grantor waives any requirement for rent on the basis that the costs of setting and collecting the rent would exceed any rent which may be collected.

5.0 OTHER CHARGES

5.1 In addition to Compensation, the Concessionaire must pay all rates, levies, taxes, duties, assessments, charges, and other outgoings which may be charged, levied, or reasonably assessed, or which may become payable in relation to the Easement Area and which are attributable to the Concessionaire's use of or activity on the Easement Area.

6.0 CONCESSION ACTIVITY

6.1 The Concessionaire is not to use the Easement Area for any purpose other than the Concession Activity.

7.0 COMPLIANCE

- 7.1 The Concessionaire will comply where relevant:
 - (a) with the provisions of any conservation management strategy or conservation management plan under Part IIIA of the Conservation Act 1987 together with any amendment or review of any strategy or plan whether approved before, on, or after the date on which this Document takes effect; and
 - (b) with the Conservation Act 1987, the Reserves Act 1977, the Resource Management Act 1991 and the Health and Safety in Employment Act 1992 and any other statute, ordinance, regulation, bylaw, or other enactment (collectively the "Legislation") affecting or relating to the Easement Area or affecting or relating to the Concession Activity.

8.0 CONCESSIONAIRE'S STRUCTURES, FACILITIES AND LAND ALTERATIONS

- 8.1 The Concessionaire must not erect or bring on to the Easement Area any Structure, install any facility, or alter the Land in any way without the prior written consent of the Grantor.
- 8.2 The Concessionaire must keep and maintain any Structures, and facilities on and alterations to the Easement Area in good repair.
- 8.3 On expiry or early termination of this Document either as to the whole or any part of the Easement Area, the Concessionaire will not be entitled to compensation for any improvements and any Structure or facilities remaining on the Easement Area are to become the property of the Grantor.
- 8.4 If requested by the Grantor, the Concessionaire must, within such time as the Grantor determines, remove all Structures, facilities or other improvements erected or installed by the Concessionaire and make good at the Concessionaire's own expense all damage done by the removal and must leave the Easement Area in a clean and tidy condition to the satisfaction of the Grantor.

9.0 PROTECTION OF THE ENVIRONMENT

- 9.1 Except as approved in writing by the Grantor the Concessionaire will not, whether by act or omission:
 - (a) interfere with, remove, damage, or endanger the natural features, indigenous animals and plants, or historic resources on the Easement Area; or

- (b) bring any plants, or animals (except those stipulated in Item 4 of Schedule 1) on to the Easement Area; or
- (c) deposit on the Easement Area debris, rubbish or other dangerous or unsightly matter, or contaminate any water body on the Easement Area; or
- (d) pile or store materials in any place on the Easement Area where they may obstruct the public or create a nuisance; or
- (e) conduct any noxious, noisome, dangerous or offensive activity on the Easement Area; or
- (f) top-dress, burn, sow seed, or carry out earthworks (including tracking, drainage or ditching) on the Easement Area; or
- (g) disturb or allow stock to disturb any stream or watercourse on the Easement Area; or
- (h) light any fire on the Easement Area.
- 9.2 The Concessionaire, must at the Concessionaire's expense:
 - (a) if required by the Grantor take all steps necessary to control any pest, insect, or rodent infestation occurring on or emanating from the Easement Area or any Structure or facility on the Easement Area;
 - (b) comply strictly with the provisions of the Biosecurity Act 1993.
- 9.3 The Concessionaire must ensure that the Concessionaire's employees, agents, contractors, licensees and invitees comply with the obligations imposed on the Concessionaire under clause 9
- 9.4 The Concessionaire may bring firearms on to the Easement Area for use in connection with the Concession Activity and pest control operations.
- 9.5 The Concessionaire may for purposes of the Concession Activity take onto or use vehicles on the Easement Area on existing formed access tracks only.

10. TEMPORARY SUSPENSION

10.1 The Grantor may, at any time in exercise of the Grantor's powers, close all or part of the Easement Area for such period as she/he considers necessary.

11.0 TERMINATION

- 11.1 The Grantor may terminate this Document by notice in writing to the Concessionaire if:
 - (a) the Concessionaire breaches any terms of this Document; and
 - (b) the Grantor has notified the Concessionaire in writing of the breach; and
 - (c) the Concessionaire does not rectify the breach within 28 days of receiving notification.
- 11.2 Immediately on termination the Concessionaire must execute a surrender of this Document if the Grantor so requires it.

12.0 INDEMNITIES AND INSURANCE

12.1 The Concessionaire will indemnify and keep indemnified the Grantor against all claims made by any person in respect of any injury, loss, or damage, including fire, caused or suffered as a result of or arising out of any acts or omissions of the Concessionaire, its employees, agents, contractors, licensees or invitees or

otherwise caused as a result of its use of the Easement Area or the Concessionaire's carrying out of the Concession Activity on the Easement Area.

- 12.2 This indemnity is to continue after the expiry or other determination of this Document in respect of those acts or omissions occurring or arising before its expiry or determination.
- 12.3 Without prejudice to or in any way limiting its liability under clause 12.1 the Concessionaire must take out and keep in force during the Term if required by the Grantor:
 - (a) a policy of public liability insurance against liability for loss, damage or injury from any one single accident or event arising out of its conduct of the Concession Activity on the Easement Area and covering:
 - (i) general indemnity for a sum not less than the amount specified in Item 7 of Schedule 1; and
 - (ii) Forest and Rural Fires Act 1977 extension for a sum not less than the amount specified in Item 8 of Schedule 1; and
 - (b) statutory liability insurance for the amount specified in Item 9 of Schedule 1; and
 - (c) such other policy or policies of insurance against any other liability and for such other sums which the Grantor specifies in Item 10 of Schedule 1.
- 12.4 With respect to clause 12.3 the Concessionaire must before commencing the Concession Activity and on each renewal of insurance, provide the Grantor with certificates of insurance issued by the Concessionaire's insurer confirming the nature, amount and duration of cover.

13.0 ASSIGNMENT

- 13.1 The Concessionaire is not to transfer, sublicence, assign, mortgage or otherwise dispose of the Concessionaire's interest under this Document or any part of it without the prior written consent of the Grantor. The Grantor may, in the Grantor's discretion, decline to grant consent under this clause.
- 13.2 If the Grantor gives consent under this clause the Concessionaire is to remain liable to observe and perform the terms and conditions of this Document throughout the Term and is to procure from the transferee, sublicensee, or assignee a covenant to be bound by the terms and conditions of this Document unless the Grantor otherwise provides in writing.
- 13.3 The Concessionaire must pay the costs reasonably incurred by the Grantor incidental to any application for consent, whether or not such consent is granted.
- 13.4 Any change in the shareholding of the Concessionaire altering the effective control of the Concessionaire will be deemed to be an assignment and will require the consent of the Grantor.

14.0 DISPUTE RESOLUTION AND ARBITRATION

- 14.1 If any dispute arises between the parties in connection with this Document, the parties must, without prejudice to any other rights they have under this Document, attempt to resolve the dispute by negotiation or other informal dispute resolution techniques agreed by the parties.
- 14.2 If the dispute is not capable of resolution by agreement within 14 days of written notice by one party to the other (or such further period as the parties may agree to in writing) either party may refer the dispute to the Disputes Tribunal, where relevant, or to mediation with a mediator agreed between the parties.
- 14.3 If the parties do not agree on a mediator, the President of the local branch of the New Zealand Law Society in the region in which the Easement Area is situated is to appoint the mediator.

WGNHO-118917 – Easement Concession – Version 4 15 July 2002 DOCDM-525182 Larches – Droving Easement.

- 14.4 In the event that the dispute is not resolved by mediation within 2 months of the date of referral to mediation the parties agree that the provisions of the Arbitration Act 1996 will apply.
- 14.5 Notwithstanding any provision to the contrary in the Arbitration Act 1996, if the parties do not agree on an arbitrator within 10 working days of a party giving written notice of the requirement to appoint an arbitrator the President of the local branch of the New Zealand Law Society in the region in which the Easement Area is located is to appoint the arbitrator. The arbitrator must not be a person who has participated in an informal dispute resolution procedure in respect of the dispute.
- 14.6 All arbitration proceedings are to take place in New Zealand and to be governed by New Zealand law.
- 14.7 The parties agree that the results of any arbitration are to be binding on the parties.

15.0 NOTICES

- 15.1 Any notice to be given under this Document by one party to the other is to be in writing and made by personal delivery, by pre-paid post or by facsimile addressed to the receiving party at the address or facsimile number set out in Item 11 of Schedule 1.
- 15.2 A notice given in accordance with clause 15.1 will be deemed to have been received:
 - (a) in the case of personal delivery, on the date of delivery;
 - (b) in the case of pre-paid post, on the third working day after posting;
 - (c) in the case of facsimile, on the Working Day on which it is dispatched or, if dispatched after 5.00pm on a Working Day, or if dispatched on a non-working day, on the next Working Day after the date of dispatch.

16.0 RELATIONSHIP OF PARTIES

- 16.1 Nothing expressed or implied in this Document shall be construed as:
 - (a) conferring on the Concessionaire any right of exclusive occupation or use of the Easement Area;
 - (b) preventing the Grantor from granting similar concessions to other persons;
 - (c) derogating from the rights of the Grantor and the public to have access across the Easement Area.

17.0 SPECIAL CONDITIONS

- 17.1 Special conditions relating to this Document are set out in Schedule 2.
- 17.2 The standard conditions contained in this Document must be read subject to any special conditions.

Signed by :

for and on behalf of the Minister of Conservation pursuant to a written delegation (or designation as the case may be) in the presence of :

Witness:

Occupation: ' Address:

Signed by James Peter Robertson, Leslie James William Stewart and Roger Norman Macassey as Concessionaire by:

Signature

Signature

Signature

in the presence of :

Witness: Occupation: Address:

WGNHO-118917 – Easement Concession – Version 4 15 July 2002 DOCDM-525182 Larches – Droving Easement.

7 January 2010

Servient Land:

1.

SCHEDULE 1

Area outlined in pink and labelled CA2 on the Proposed Designations Plan. (see definition of Servient Land

- in clause 1.1) 2. **Dominant Land:** (see definition of Dominant Land in clause 1.1) Area outlined in green on the Proposed Designations Plan. 3. **Easement Area:** (see definition of Easement Area in clause 1.1) Dashed green line between the points marked [] [d-e on the Designations Plan] being a 20 metre strip right lined on the conservation - freehold boundary. 4. **Concession Activity:** (see definition of Concession Activity in clause 1.1.) Droving of sheep with or without farm dogs, motorcycles or ATVs. 5. Term: 10 years ____ commencing on ____ (see clause 3.1) 6. Compensation: A one-off fee has (in effect) been accounted for on behalf of the Grantor as part of the substantive proposal put by the Commissioner of Crown Lands and accepted by the Concessionaire on and for which an approved plan has been registered pursuant to section 70 of the [date] Crown Pastoral Land Act 1998. (see clause 4.1) 7. Public Liability General Indemnity Cover: (see clause 12.3) for \$1,000,000 8. Public Liability Forest & Rural Fire Act Extension: (see clause 12.3) for \$1,000,000 9. **Statutory Liability Insurance** (see clause 12.3) Nil 10 Other Types of Insurance: Not Applicable (see clauses 12.3) 11. Address for Notices (including facsimile number): (see clause 15)
 - (a) Grantor Conservation House, 77 Lower Stuart Street, Dunedin Telephone (03) 477–0677 Facsimile (03) 477–8626
 (b) Concessionaire JP Robertson LJ Stewart And RN Macassey
 - (b) Concessionaire JP Robertson LJ Stewart And RN Macassey C/- Jamie Robertson Facsimile (03) 443 7428

WGNHO-118917 – Easement Concession – Version 4 15 July 2002 DOCDM-525182 Larches – Droving Easement. 1

-9-

SCHEDULE 2

Special Conditions

Access

1. In carrying out the Concession Activity the Concessionaire must take all reasonable care to avoid damage to the soil and vegetation of the Easement Area and, in particular, avoid using the Easement Area when conditions such as softening during frost thaw render the Easement Area vulnerable to damage.

^{2.} Clause 4.2 of the standard terms and conditions is deleted.

Appendix 5 Form of Public Access Easement to be Created (Shown as c-i-h on the Plan)

TRANSFER GRANT OF EASEMENT IN GROSS

Public Access

Land Transfer Act 1952

This page does not form part of the Transfer.

Easement in Gross for Public Access (adapted from Otaco 37213). DOCDM-476154- The Larches Public Access c-i-h.

RELEASED UNDER THE OFFICIAL INFORMATION ACT

Land Transfer Act 1952

If there is not enough space in any of the panels below, cross-reference to and use the approved Annexure Schedule: no other format will be received.

Land Registration District OTAGO		
Certificate of Title No.	All or Part?	Area and legal description – Insert only when part or Stratum, CT

Transferor Sumames must be <u>underlined</u>

<u>COMMISSIONER OF CROWN LANDS</u>, acting pursuant to section 80 of the Crown Pastoral Land Act 1998

Transferee Surnames must be underlined

HER MAJESTY THE QUEEN, acting by and through the Minister of Conservation

Estate or Interest or Easement to be created: Insert e.g. Fee simple; Leasehold in Lease No.; Right of way etc.

Public Access Easement in Gross under section 7(2) of the Conservation Act 1987 (continued on pages 2, 3 and 4 of Annexure Schedule).

The various considerations set out in a substantive proposal accepted under the Crown Pastoral Land Act 1998 on the day of

Operative Clause

For the above consideration (receipt of which is acknowledged) the TRANSFEROR TRANSFERS to the TRANSFEREE all the transferor's estate and interest in the land in the above Certificate(s) of Title and if an easement is described above such is granted or created.

Dated this day of

Attestation

Signed by acting under written delegation from the Commissioner of Crown Lands	Signed in my presence by the Transferor Signature of Witness Witness to complete in BLOCK letters (unless typewritten or legibly stamped)	(continued on page 4 of Annexure Schedule)
• •	Witness name	
	Occupation	
	Address	
Signature. or common seal of Transfero		

Certified correct for the purposes of the Land Transfer Act 1952

Easement in Gross for Public Access (adapted from Otaco 37213).

Certified that no corology and 4076 is payable of an entropy and cheque Duties Act 1971. (DELETE INAPPLICABLE CERTIFICATE)

Approved by Register-General of Land under No. 1995/5003 Annexure Schedule

Insert below

"Mortgage", "Transfer", "Lease", etc

	Dated	Page	of	Pages
, Definitions	-			

Definitions

- 1. In this transfer unless the context otherwise requires:
 - 1.1 "Easement Area" means that part of the Servient Land being 10 metres wide marked [*c-i-h on the Designation Plan*] "[]" on Deposited Plan/S.O. Plan No []]
 - 1.2 "Servient Land" means the land owned by the Transferor and described on page 1.
 - 1.3 "Transferee" means Her Majesty the Queen acting by and through the Minister of Conservation and includes the Transferee's tenants, agents, contractors, and licensees; and any employee or contractor of the Director-General of Conservation; and any member of the public.
 - 1.4 "Transferor" means the owner of the Servient Land described on page 1 and includes the Transferor's tenants and invitees.

Standard Easement Terms

<u>Access</u>

- 2. The Transferee has the right in common with the Transferor to pass and re-pass at any time over and along the Easement Area on foot, on or accompanied by horses, or by non-motorised vehicle powered by a person or persons.
- 3. The Transferor must keep the Easement Area clear at all times of obstructions whether caused by parked vehicles, deposit of materials or unreasonable impediment to the use and enjoyment of the Easement Area, where such event or outcome is caused by or under the control of the Transferor.
- 4. The Transferee must take all reasonable care to avoid damage to the soil and vegetation of the Easement Area and, in particular, avoid using the Easement Area when conditions such as softening during frost thaw render the Easement Area vulnerable to damage.

Exclusion of Schedules

5. The rights and powers contained in Schedule 4 of the Land Transfer Regulations 2002 and Schedule 5 of the Property Law Act 2007 are expressly negatived.

<u>Term</u>

6. The easement created by this transfer is to be in perpetuity.

If this Annexure Schedule is used as an expansion of an instrument, all signing parties and either their witnesses or their solicitors must put their signatures or initials here.

Easement in Gross for Public Access (adapted from Otaco 37213). DOCDM-476154- The Larches Public Access c-i-h.

Temporary Suspension

7. The Transferee (not being a member of the Public) may, at any time in exercise of her/his powers, temporarily close all or part of the Easement Area for such period as she/he considers necessary.

Dispute Resolution

- 8.1 If a dispute arises between the Transferor and Transferee (not being a member of the Public) concerning the rights, management and operation created by this transfer the parties are to enter into negotiations in good faith to resolve it.
- 8.2 If the dispute is not resolved within 14 days of written notice by one party to the other it is to be referred to mediation.
- 8.3 If the dispute is not resolved within 21 days or such other period as agreed to in writing between the parties after the appointment of the mediator, the parties must submit to the arbitration of an independent arbitrator appointed jointly by the parties or, if one cannot be agreed within 14 days, to an independent arbitrator appointed by the President for the time being of the local branch of the New Zealand Law Society in which the Servient Land is situated.
- 8.4 The arbitration is to be determined in accordance with the Arbitration Act 1996 and its amendments or any enactment passed in substitution.

<u>Notice</u>

- 9.1 A notice to be given under this transfer by one party to the other is to be in writing and must:
 - (a) be hand delivered to the receiving party; or
 - (b) be sent by ordinary post to the receiving party;
 - (c) be sent by facsimile to the receiving party.
- 9.2 If clause 9.1(b) applies the notice will be deemed to be received by the receiving party on such date on which the ordinary post would be delivered.
- 9.3 If clause 9.1(c) applies the notice will be deemed to have been received on the day on which it is dispatched or, if dispatched after 5.00pm, on the next day after the date of dispatch.

Special Easement Terms

- 10 The standard easement terms contained above must be read subject to any special easement terms set out below.
- 11 The Transferee (not being a member of the public) has the right:
 - 11.1 To mark the Easement Area as appropriate.
 - 11.2 To erect and maintain stiles or horse gates.
 - 11.3 To erect and maintain signs informing the public of their rights and responsibilities in relation to the Easement Area.
 - 11.4 To construct and maintain a benched track on the Easement Area.

Easement in Gross for Public Access (adapted from Otaco 37213). DOCDM-476154- The Larches Public Access c-i-h.

7 January 2010.

(

If this Annexure Schedule is used as an expansion of an instrument, all signing parties and either their witnesses or their solicitors must put their signatures or initials here.

- 11.5 To use whatever reasonable means of access she thinks fit over the Easement Area to carry out the works in clause 11.1 to 11.4.
- 12 The Transferor must install gates no less than 2 metre in width. The Transferor may lock those gates located on the property boundary provided that a key is provided to the Transferee so that members of the public can obtain a key to exercise their right to ride horses on the Easement Area.
- 13 Persons accompanied by dogs and/or carrying any firearms are not permitted to use the Easement Area.
- 14 The Transferee accepts that if there is a persistent problem with members of the public trespassing off the Easement Area, camping, taking guns or dogs, depositing toilet waste or rubbish, she, acting through the Minister of Conservation, will in consultation with the Transferor develop a strategy to eliminate or ameliorate the problem. Possible remedies include erection of additional signage, strategic placement of fencing, erection of gates and stiles and publicity (including brochures and visitor centre information). The Transferee will meet capital costs associated with the strategy.
- 15 If the Transferee exercises his/her right to form or mark a track or otherwise promotes access onto the Easement Area, he/she agrees that a connecting track will not be constructed on that part of the Cardrona River marginal strip adjoining the Easement Area which lies on an elevated terrace marked "A" to "B" on the plan attached as Schedule 1. This term is intended to discourage public use of a section of marginal strip which due to river encroachment now lies immediately adjacent to the Transferor's implement and wool sheds. The Transferee acknowledges that to construct a track around the base of the terrace will require river protection works to be undertaken.

Continuation of "Attestation"

Signed for and on behalf of Her Majesty the Queen by

under a written delegation in the presence of:

Witness (Signature)

Name

Address

Occupation

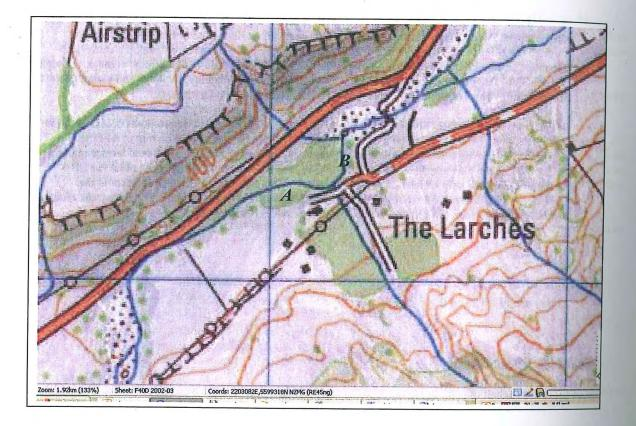
Easement in Gross for Public Access (adapted from Otaco 37213). DOCDM-476154- The Larches Public Access c-i-h.

7 January 2010.

If this Annexure Schedule is used as an expansion of an instrument, all signing parties and either their witnesses or their solicitors must put their signatures or initials here.

Footnote: In substitution of the SO Plan (which has yet to be prepared), the proposed easement described in clause 1 is marked on the Designations Plan.

Schedule One



Easement in Gross for Public Access (adapted from Otaco 37213). DOCDM-476154- The Larches Public Access c-i-h.

7 January 2010.

If this Annexure Schedule is used as an expansion of an instrument, all signing parties and either their witnesses or their solicitors must put their signatures or initials here.

Approved by Registrar-General of Land under No. 1995/1004

TRANSFER GRANT OF EASEMENT IN GROSS 1. Public Access

Land Transfer Act 1952

Law Firm Acting

Conservancy Solicitor Department of Conservation Dunedin

Auckland District Law Society REF:4135

This page is for Land Registry Office use only.

Easement in Gross for Public Access (adapted from Otac (ARCEP): for "Law Firm Acting") DOCDM-476154- The Larches Public Access c-i-h.

Appendix 6 Form of Public Access Easement to be Created (Shown as a-a1, a-b, c-d & e-f-g on the Plan)

TRANSFER GRANT OF EASEMENT IN GROSS

- 1. Public Access
- 2. Car Parking

Land Transfer Act 1952

This page does not form part of the Transfer.

Otaco-37213 Adapted from easement in gross template Docdm-476068. Larches "a-b, a-a¹, c-d & e-f-g". July 2004 7 January 2010

TRANSFER RELEASED UNDER THE OFFICIAL INFORMATION ACT Land Transfer Act 1952

If there is not enough space in any of the panels below, cross-reference to and use the approved Annexure Schedule: no other format will be received.

Land	Registrat	tion District

Otago		

All

Certificate of Title No. All or Part? Area and legal description - Insert only when part or Stratum, CT

Transferor Surnames must be underlined

<u>COMMISSIONER OF CROWN LANDS</u>, acting pursuant to section 80 of the Crown Pastoral Land Act 1998

Transferee Surnames must be underlined

HER MAJESTY THE QUEEN, acting by and through the Minister of Conservation

Estate or Interest or Easement to be created: Insert e.g. Fee simple; Leasehold in Lease No.; Right of way etc.

Public Access and Management Purposes Easement in Gross under section 7(2) of the Conservation Act 1987 (continued on pages 2, 3 and 4 of Annexure Schedule).

The various considerations set out in a substantive proposal accepted under the Crown Pastoral Land Act 1998 on the day of

Operative Clause

For the above consideration (receipt of which is acknowledged) the TRANSFEROR TRANSFERS to the TRANSFEREE all the transferor's estate and interest in the land in the above Certificate(s) of Title and if an easement is described above such is granted or created.

Dated this day of

Attestation

Signed by acting under written delegation from the Commissioner of Crown Lands	Signed in my presence by the Transferor Signature of Witness	(continued on page 4 of Annexure Schedule)
	Witness to complete in BLOCK letters (unless typewritten or legibly stamped)	
	Witness name	
	Occupation	
	Address	
Signature, or common seal of Transferor		

Certified correct for the purposes of the Land Transfer Act 1952

Otaco-37213 Adapted from easement in gross template July 2004 Docdm-476068. Larches "a-b, a-a¹, c-d & e-f-g".

Solicitor for the Transferee

Approved by Register-General of Land under No. 1995/5003 Annexure Schedule

Insert below "Mortgage", "Transfer", "Lease", etc

Dated	 Page	of	Pages	
		 	1	

Definitions

1. In this transfer unless the context otherwise requires:

- 1.1 "Easement Area" means that part of the Servient Land being 20 metres wide which is marked ["a-b, a-a^l, c-d & e-f-g" on the designations plan] "[]" on Deposited Plan/S.O. Plan No [] and includes the Parking Area.
- 1.2 "Parking Area" means that part of the Servient Land marked ["a"] on the Designations Plan] "[]" on S.O. Plan No [].
- 1.3 "Servient Land" means the land owned by the Transferor and described on page 1.
- 1.4 "Transferee" means Her Majesty the Queen acting by and through the Minister of Conservation and includes the Transferee's tenants, agents, contractors, and licensees; and any employee or contractor of the Director-General of Conservation; and any member of the public.
- 1.5 "Transferor" means the owner of the Servient Land described on page 1 and includes the Transferor's tenants and invitees.

Standard Easement Terms

<u>Access</u>

- 2. The Transferee has the right:
 - 2.1 In common with the Transferor to pass and re-pass at any time over and along the Easement Area on foot, on or accompanied by horses, or by non-motorised vehicle powered by a person or persons.
 - 2.2 In common with the Transferor from time to time to park vehicles on the Parking Area.
- 3. The Transferor must keep the Easement Area clear at all times of obstructions whether caused by parked vehicles (other than the Parking Area which is usable in common with the Transferee), deposit of materials or unreasonable impediment to the use and enjoyment of the Easement Area, where such event or outcome is caused by or under the control of the Transferor.
- 4. The Transferee must take all reasonable care to avoid damage to the soil and vegetation of the Easement Area and, in particular, avoid using the Easement Area when conditions such as softening during frost thaw render the Easement Area vulnerable to damage.

If this Annexure Schedule is used as an expansion of an instrument, all signing parties and either their witnesses or their solicitors must put their signatures or initials here. Otaco-37213 Adapted from easement in gross template July 2004 Docdm-476068. Larches "a-b, a-a¹, c-d & e-f-g ". 7 January 2010

Exclusion of Schedules

5. The rights and powers contained in Schedule 4 of the Land Transfer Regulations 2002 and the Fifth Schedule of the Property Law Act 2007 are expressly negatived.

<u>Term</u>

6. The easement created by this transfer is to be in perpetuity.

Temporary Suspension

7. The Transferee (not being a member of the Public) may, at any time in exercise of her/his powers, temporarily close all or part of the Easement Area for such period as she/he considers necessary.

Dispute Resolution

- 8.1 If a dispute arises between the Transferor and Transferee (not being a member of the Public) concerning the rights, management and operation created by this transfer the parties are to enter into negotiations in good faith to resolve it.
- 8.2 If the dispute is not resolved within 14 days of written notice by one party to the other it is to be referred to mediation.
- 8.3 If the dispute is not resolved within 21 days or such other period as agreed to in writing between the parties after the appointment of the mediator, the parties must submit to the arbitration of an independent arbitrator appointed jointly by the parties or, if one cannot be agreed within 14 days, to an independent arbitrator appointed by the President for the time being of the local branch of the New Zealand Law Society in which the Servient Land is situated
- 8.4 The arbitration is to be determined in accordance with the Arbitration Act 1996 and its amendments or any enactment passed in substitution.

Notice

- 9.1 A notice to be given under this transfer by one party to the other is to be in writing and must:
 - (a) be hand delivered to the receiving party; or
 - (b) be sent by ordinary post to the receiving party;
 - (c) be sent by facsimile to the receiving party.
- 9.2 If clause 9.1(b) applies the notice will be deemed to be received by the receiving party on such date on which the ordinary post would be delivered.
- 9.3 If clause 9.1(c) applies the notice will be deemed to have been received on the day on which it is dispatched or, if dispatched after 5.00pm, on the next day after the date of dispatch.

Otaco-37213 Adapted from easement in gross template Docdm-476068. Larches "a-b, a-a¹, c-d & e-f-g". July 2004 7 January 2010

If this Annexure Schedule is used as an expansion of an instrument, all signing parties and either their witnesses or their solicitors must put their signatures or initials here.

Special Easement Terms

- 10 The standard easement terms contained above must be read subject to any special easement terms set out below.
- 11 The Transferee (not being a member of the public) has the right:
 - 11.1 To mark the Easement Area as appropriate.
 - 11.2 To erect and maintain stiles or horse gates.
 - 11.3 To erect and maintain signs informing the public of their rights and responsibilities in relation to the Easement Area.
 - 11.4 To construct and maintain a benched track on that part of the Easement Area on which there is not an existing track.
 - 11.5 To construct and maintain a car park on the Parking Area.
 - 11.6 To erect and maintain a fence around the Parking Area.
 - 11.7 To use whatever reasonable means of access she thinks fit over the Easement Area to carry out the works in clause 11.1 to 11.6.
- 12 The Transferor must install gates no less than 3.6 metres in width. The Transferor may lock those gates located on the property boundary provided that a key is provided to the Transferee so that members of the public can obtain a key to exercise their right to ride horses on the Easement Area.
- 13 When using the Easement Area the Transferee (being a member of the public) may carry a gun, if the Transferee has a hunting permit issued by the Director General of Conservation for the land to which the easement provides access.
- 14 Persons accompanied by dogs are not permitted to use the Easement Area.
- 15 That part of the Easement Area labelled [] [c-d & e-f-g on the designations plan] is closed to entry by members of the public between 10 October and 10 November (inclusive) for lambing purposes. This closure will cease to apply in the event that the Land ceases to be utilised for sheep farming.
- 16 The Transferee accepts that if there is a persistent problem with members of the public trespassing off the Easement Area, camping, taking guns or dogs, depositing toilet waste or rubbish, she, acting through the Minister of Conservation, will in consultation with the Transferor develop a strategy to eliminate or ameliorate the problem. Possible remedies include erection of additional signage, strategic placement of fencing, erection of gates and stiles and publicity (including brochures and visitor centre information). The Transferee will meet capital costs associated with the strategy.
- 17 The Transferee has the right in common with the Transferor to pass and repass over and along the Parking Area on foot, by horse and with motor vehicle or non-motorised vehicle powered by a person or persons at any time and to stop leave and park any such motor vehicle or non-motorised vehicle powered by a person or persons on the Parking Area.

If this Annexure Schedule is used as an expansion of an instrument, all signing parties and either their witnesses or their solicitors must put their signatures or initials here.

Otaco-37213 Adapted from easement in gross template Docdm-476068. Larches "a-b, a-a¹, c-d & e-f-g ".

July 2004 7 January 2010

Continuation of "Attestation"

Signed for and on behalf of).
Her Majesty the Queen by)
under a written delegation in the presence of:))

Witness (Signature)

Name_____

Address _____

Occupation _____

Footnote: In substitution of the SO Plan (which has yet to be prepared), the proposed easement described in clause 1 is marked on the Plan.

If this Annexure Schedule is used as an expansion of an instrument, all signing parties and either their witnesses or their solicitors must put their signatures or initials here. Otaco-37213 Adapted from easement in gross template Docdm-476068. Larches "a-b, a-a¹, c-d & e-f-g".

July 2004 7 January 2010 (

Approved by Registrar-General of Land under No. 1995/1004

TRANSFER GRANT OF EASEMENT IN GROSS

1. Public Access 2. Parking

Land Transfer Act 1952

Law Firm Acting

Conservancy Solicitor Department of Conservation Dunedin

Auckland District Law Society REF:4135

This page is for Land Registry Office use only.

(except for "Law Firm Acting")

Otaco-37213 Adapted from easement in gross template Docdm-476068. Larches "a-b, a-a¹, c-d & e-f-g". July 2004 7 January 2010

Appendix 7 Form of Conservation Management Access Easement to be Created (Shown as kk1-k2, k1-f, a-a1, a-b, c-d & e-f-g on the Plan)

TRANSFER GRANT OF EASEMENT IN GROSS

Access for Management Purposes

Land Transfer Act 1952

This page does not form part of the Transfer.

OTACO-38229 Easement for Mgmt in Gross Templ.doc DOCDM. 476243 - DOC Mgmt. The Larches k-k¹, k¹-k², k¹-f, a-b-c-d, a-a¹ & e-f-g

7 January 2010

RELEASED UNDER THE OFFICIAL INFORMATION ACT

If there is not enough space in any of the panels below, cross-reference to and use the approved Annexure Schedule: no other format will be received.

Land Registration	District	

OTAGO	
-------	--

Certificate of Title No. All or Part? Area and legal description - Insert only when part or Stratum, CT

ALL	
•	

Transferor Surnames must be <u>underlined</u>

<u>COMMISSIONER OF CROWN LANDS</u>, acting pursuant to section 80 of the Crown Pastoral Land Act 1998

Transferee Surnames must be underlined

HER MAJESTY THE QUEEN, acting by and through the Minister of Conservation

Estate or Interest or Easement to be created: Insert e.g. Fee simple; Leasehold in Lease No.; Right of way etc.

Management Purposes Easement in Gross under section 7(2) of the Conservation Act 1987 (continued on pages 2, 3 and 4 of Annexure Schedule).

The various considerations set out in a substantive proposal accepted under the Crown Pastoral Land Act 1998 on the day of

Operative Clause

For the above consideration (receipt of which is acknowledged) the TRANSFEROR TRANSFERS to the TRANSFEREE all the transferor's estate and interest in the land in the above Certificate(s) of Title and if an easement is described above such is granted or created.

Dated this day of

Attestation

Signed by acting under written delegation from the Commissioner of Crown Lands	Signed in my presence by the Transferor Signature of Witness (continued on page 4 of Annexur Witness to complete in BLOCK letters (unless typewritten or legibly stamped)	
	Witness name	
2		
	Occupation	
	Address	
Signature, or common seal of Transferor		

Certified correct for the purposes of the Land Transfer Act 1952

OTACO-38229 Easement for Mgmt in Gross Templ.doc DOCDM. 476243 - DOC Mgmt. The Larches k-k¹, k¹-k², k¹-f, a-b-c-d, a-a¹ & e-f-g

Approved by Register-General of Land under No. 1995/5003 Annexure Schedule

Insert below

"Mortgage", "Transfer", "Lease", etc

Dated	 Page	of	Pages

Definitions

- 1. In this transfer unless the context otherwise requires:
 - 1.1 "Easement Area" means that part of the Servient Land (marked k-k^l, k^l-k², k^l-f, a-b-c-d, a-a^l & e-f-g on the Designation Plan) being 20metres wide which is marked "[]" on S.O. Plan No []].
 - 1.2 "Management Purposes" means:
 - the protection of a significant inherent value of the land managed by the Transferee in the vicinity of the easement area.
 - The management of the land administered by the Transferee in a way that is ecologically sustainable.
 - 1.3 "Servient Land" means the land owned by the Transferor and described on page 1.
 - 1.4 "Transferee" means Her Majesty the Queen acting by and through the Minister of Conservation and includes the Transferee's tenants, agents, contractors, invitees, and licensees; and any employee or contractor of the Director-General of Conservation.
 - 1.5 "Transferor" means the owner of the Servient Land described on page 1 and includes the Transferor's tenants and invitees.

Standard Easement Terms

Access

- 2. The Transferee has the right to pass and re-pass at any time over and along the Easement on foot, or on or accompanied by horses, or by motor vehicle, or by non motorised vehicle powered by person or persons, with or without machinery and implements of any kind, or with or without guns and dogs, for Management Purposes.
- 3. The Transferor must keep the Easement Area clear at all times of obstructions whether caused by parked vehicles, deposit of materials or unreasonable impediment to the use and enjoyment of the Easement Area, where such event or outcome is caused by or under the control of the Transferor.
- 4. The Transferee must take all reasonable care to avoid damage to the soil and vegetation of the Easement Area and, in particular, avoid using the Easement Area when conditions such as softening during frost thaw render the Easement Area vulnerable to damage.

Exclusion of Schedules

If this Annexure Schedule is used as an expansion of an instrument, all signing parties and either their witnesses or their solicitors must put their signatures or initials here.

OTACO-38229 Easement for Mgmt in Gross Templ.doc DOCDM. 476243 - DOC Mgmt. The Larches k-k¹, k¹-k², k¹-f, a-b-c-d, a-a¹ & e-f-g

7 January 2010

5. The rights and powers contained in Schedule 4 of the Land Transfer Regulations 2002 and Schedule 5 of the Property Law Act 2007 are expressly negatived.

<u>Term</u>

6. The easement created by this transfer is to be in perpetuity.

Temporary Suspension

7. The Transferee may, at any time in exercise of her/his powers, temporarily close all or part of the Easement Area for such period as she/he considers necessary.

Dispute Resolution

- 8.1 If a dispute arises between the Transferor and Transferee concerning the rights, management and operation created by this transfer the parties are to enter into negotiations in good faith to resolve it.
- 8.2 If the dispute is not resolved within 14 days of written notice by one party to the other it is to be referred to mediation.
- 8.3 If the dispute is not resolved within 21 days or such other period as agreed to in writing between the parties after the appointment of the mediator, the parties must submit to the arbitration of an independent arbitrator appointed jointly by the parties or, if one cannot be agreed within 14 days, to an independent arbitrator appointed by the President for the time being of the Branch of the New Zealand Law Society in which the Servient Land is situated.
- 8.4 The arbitration is to be determined in accordance with the Arbitration Act 1996 and its amendments or any enactment passed in substitution.

<u>Notice</u>

- 9.1 A notice to be given under this transfer by one party to the other is to be in writing and must:
 - (a) be hand delivered to the receiving party; or
 - (b) be sent by ordinary post to the receiving party;
 - (c) be sent by facsimile to the receiving party.
- 9.2 If clause 9.1(b) applies the notice will be deemed to be received by the receiving party on such date on which the ordinary post would be delivered.
- 9.3 If clause 9.1(c) applies the notice will be deemed to have been received on the day on which it is dispatched or, if dispatched after 5.00pm, on the next day after the date of dispatch.

Special Easement Terms

- 10 The standard easement terms contained above must be read subject to any special easement terms set out below.
- 11 The Transferor is under no obligation to maintain the Easement Area to any standard other than that which is necessary for his own purposes.
- 12 Prior to using the Easement Area the Transferee shall give at least 24 hours notice by telephone, facsimile or e mail to the Transferor and shall have regard to reasonable requests by the Transferor relating to farm management issues. This clause does not apply if the Transferee considers the situation to be an emergency or if the Transferor is unable to be contacted, although the Transferee will make reasonable efforts to contact the Transferor before entering the Easement Area.

DOCDM. 476243 - DOC Mgmt. The Larches k-k¹, k¹-k², k¹-f, a-b-c-d, a-a¹ & e-f-g 7 January 2010 If this Annexure Schedule is used as an expansion of an instrument, all signing parties and either their witnesses or their solicitors must put their signatures or initials here.

OTACO-38229 Easement for Mgmt in Gross Templ.doc

Continuation of "Attestation"

Signed for and on behalf of	
Her Majesty the Queen acting	
by and through the Minister of Conservation	
by Marian Joyce van der Goes	
under a written delegation in the	
presence of:	•

.

Witness (Signature)

Name ______

l

Address _____

Occupation _____

.

Footnote: In substitution of the SO Plan (which has yet to be prepared), the proposed easement described in clause 1 is marked on the Plan.

)

)))))

OTACO-38229 Easement for Mgmt in Gross Templ.doc DOCDM. 476243 - DOC Mgmt. The Larches k-k¹, k¹-k², k¹-f, a-b-c-d, a-a¹ & e-f-g 7 January 2010 If this Annexure Schedule is used as an expansion of an instrument, all signing parties and either their witnesses or their solicitors must put their signatures or initials here. Approved by Registrar-General of Land under No. 1995/1004

TRANSFER GRANT OF EASEMENT IN GROSS

1. Access for Management Purposes

Land Transfer Act 1952

Law Firm Acting

Conservancy Solicitor Department of Conservation Dunedin

Auckland District Law Society REF:4135

This page is for Land Registry Office use only. (except for "Law Firm Acting")

OTACO-38229 Easement for Mgmt in Gross Templ.doc DOCDM. 476243 - DOC Mgmt. The Larches k-k¹, k¹-k², k¹-f, a-b-c-d, a-a¹ & e-f-g

7 January 2010

Appendix 8 Form of Covenant to be Created (Shown as CC1 on the Plan)

DATED _____

Between

COMMISSIONER OF CROWN LANDS Pursuant to Section 80 of the Crown Pastoral Land Act 1998

and

MINISTER OF CONSERVATION ("the Minister")

COVENANT UNDER RESERVES ACT 1977 FOR CROWN PASTORAL LAND ACT 1998 PURPOSES

DOCDM -55497 – Conservation Covenant under Reserves Act 1977 – Version 5.0 DOCDM -475818 – The Larches CC1.

September 2006 07 January 20010



Department of Conservation Te Papa Atawhai

- 1 -

DOCDM -55497 – Conservation Covenant under Reserves Act 1977 – Version 5.0 DOCDM -475818 – The Larches CC1. September 2006 07 January 20010

THIS DEED of COVENANT is made the

day of

BETWEEN

COMMISSIONER OF CROWN LANDS acting pursuant to section 80 of the Crown Pastoral Land Act 1998

AND

MINISTER OF CONSERVATION

BACKGROUND

- A. The Commissioner of Crown Lands is deemed for the purposes of section 77 of the Reserves Act 1977 to be the owner of the Land under section 80(5) of the Crown Pastoral Land Act 1998.
- B. The Land contains certain Values specified in Schedule 1.
- C. The parties agree that the Land should be managed so as to preserve the particular Values specified in Schedule 1, and that such purpose can be achieved without the Minister acquiring a fee simple or leasehold interest in the Land.
- D. An approved plan designating the Land as land over which a Covenant under section 77 of the Reserves Act 1977 is to be created has been registered under section 64 of the Crown Pastoral Land Act 1998.
- E. The Commissioner of Crown Lands has agreed to grant the Minister a Covenant over the Land to preserve the particular Values specified in Schedule 1.

OPERATIVE PARTS

.. .

In accordance with section 77 of the Reserves Act 1977, and with the intent that the Covenant run with the Land and bind all subsequent Owners of the Land, the Commissioner of Crown Lands and Minister agree as follows:

1. INTERPRETATION

1.1 In this Covenant unless the context otherwise requires:

"Act"	means the Reserves Act 1977.
"Covenant"	means this Deed of Covenant made under section 77 of the Act.
"Director-General"	means the Director-General of Conservation.
"Fence"	includes a gate.
"Fire Authority"	means a Fire Authority as defined in the Forest and Rural Fires Act 1977.
"Land"	means the land described in Schedule 1.
"Minerals"	means any mineral that is a Crown owned mineral under section 2 of the Crown Minerals Act 1991.
"Minister"	means the Minister of Conservation.
"Natural Water"	includes water contained in streams the banks of which have, from time to time, been realigned.
"Owner"	means the person or persons who from time to time is or are registered as the proprietor(s) of the Land.

Ę

"Party" or "Parties" means either the Minister or the Owner or both.

"Values"

means any or all of the Land's natural environment, landscape amenity, wildlife, freshwater life, marine life habitat or historic values as specified in Schedule 1.

"Working Day" means the period between any one midnight and the next excluding Saturdays, Sundays, and statutory holidays in the place where the Land is located.

1.2 For avoidance of doubt:

- 1.2.1 the reference to any statute in this Covenant extends to and includes any amendment to or substitution of that statute;
- 1.2.2 clause and other headings are for ease of reference only and are not to be treated as forming any part of the context or to affect the interpretation of this Covenant;
- 1.2.3 words importing the singular number include the plural and vice versa;
- 1.2.4 expressions defined in clause 1.1 bear the defined meaning in the whole of this Covenant including the Background. Where the parties disagree over the interpretation of anything contained in this Covenant and in determining the issue, the parties must have regard to the matters contained in the Background;
- 1.2.5 any obligation not to do anything must be treated to include an obligation not to suffer, permit or cause the thing to be done;
- 1.2.6 words importing one gender include the other gender;
- 1.2.7 the agreements' contained in this Covenant bind and benefit the parties and their administrators and executors, successors and assigns in perpetuity;
- 1.2.8 where clauses in this Covenant require further agreement between the parties such agreement must not be unreasonably withheld.

2. OBJECTIVE OF THE COVENANT

2.1 The Land must be managed so as to preserve the Values.

3. THE OWNER'S OBLIGATIONS

- 3.1 Unless agreed in writing by the parties, the Owner must not carry out or allow to be carried out on or in relation to the Land:
 - 3.1.1 grazing of the Land by livestock;
 - 3.1.2 subject to clauses 3.2.1 and 3.2.3, felling, removal or damage of any tree, shrub or other plant;
 - 3.1.3 the planting of any species of tree, shrub or other plant;
 - 3.1.4 the erection of any Fence, building, structure or other improvement for any purpose;
 - 3.1.5 any burning, chemical spraying, top dressing or sowing of seed;
 - 3.1.6 any cultivation, earth works or other soil disturbances;
 - 3.1.7 any archaeological or other scientific research involving disturbance of the soil;
 - 3.1.8 the damming, diverting or taking of Natural Water;

DOCDM -55497 – Conservation Covenant under Reserves Act 1977 – Version 5.0 DOCDM -475818 – The Larches CC1. September 2006 07 January 20010

- 3.1.9 any action which will cause deterioration in the natural flow, supply, quantity, or quality of water of any stream, river, lake, pond, marsh, or any other water resource affecting the Land;
- 3.1.10 any other activity which might have an adverse effect on the Values.
- 3.1.11 any prospecting or mining for Minerals, coal or other deposit or moving or removal of rock of any kind on or under the Land;
- 3.1.12 the erection of utility transmission lines across the Land.
- 3.2 The Owner must:
 - 3.2.1 eradicate or control all weeds and pests on the Land to the extent required by any statute; and in particular comply with the provisions of, and any notices given under, the Biosecurity Act 1993;
 - 3.2.2 if it is safe to do so, assist the Fire Authority to extinguish any wildfire upon or threatening the Land;
 - 3.2.3 keep the Land free from exotic tree species;
 - 3.2.4 keep the Land free from rubbish or other unsightly or offensive material arising from the Owner's use of the Land;
 - 3.2.5 subject to consultation between the Owner and the Minister and observance of any reasonable conditions imposed by the Owner, grant to the Minister or authorised agent of the Minister or any employee of the Director-General, a right of access <u>on and to</u> the Land, with or without motor vehicles, machinery, and implements of any kind, to examine and record the condition of the Land, or to carry out protection or maintenance work on the Land, or to ascertain whether the provisions of this Covenant are being observed;
 - 3.2.6 keep all Fences on the boundary of the Land in good order and condition and, notwithstanding clause 3.1.4, rebuild or replace all such Fences when reasonably required except as provided in clause 4.2.

4. THE MINISTER'S OBLIGATIONS

- 4.1 The Minister must have regard to the objective specified in clause 2.1 when considering any requests for approval under this Covenant.
- 4.2 The Minister must repair and replace to its former condition any Fence or other improvement on the Land or on its boundary which may have been damaged in the course of the Minister or any person referred to in clause 3.2.5 exercising any of the rights conferred by this Covenant.

5. IMPLEMENTATION OF OBJECTIVES

- 5.1 The Minister may;
 - 5.1.1 provide to the Owner technical advice or assistance as may be necessary or desirable to assist in meeting the objectives specified in clause 2.1;
 - 5.1.2 prepare, in consultation with the Owner, a joint plan for the management of the Land to implement the objective specified in clause 2.1.

6. **DURATION OF COVENANT**

6.1 This Covenant binds the Minister and Owner in perpetuity to the rights and obligations contained in it.

7. OBLIGATIONS ON SALE OF LAND

- 7.1 If the Owner sells, leases, or parts with possession of the Land, the Owner must ensure that the Owner obtains the agreement of the purchaser, lessee, or assignee to comply with the terms of this Covenant, including any agreement by the purchaser, lessee, or assignee to ensure that on any subsequent sale, lease, or assignment, any subsequent purchaser, lessee, or assignee must also comply with the terms of this Covenant including this clause.
- 7.2 If for any reason this Covenant remains unregistered and the Owner fails to obtain the agreement of a purchaser, lessee, or assignee to comply with the terms of this Covenant, the Owner will continue to be liable in damages to the Minister for any breach of the Covenant committed after the Owner has parted with all interest in the Land in respect of which a breach occurs.

8. MISCELLANEOUS MATTERS

8.1 Rights

8.1.1 The rights granted by this Covenant are expressly declared to be in the nature of a covenant.

8.2 Trespass Act:

- 8.2.1 Except as provided in this Covenant, the Covenant does not diminish or affect the rights of the Owner to exercise the Owner's rights under the Trespass Act 1980 or any other statute or generally at law or otherwise;
- 8.2.2 For avoidance of doubt these rights may be exercised by the Owner if the Owner reasonably considers that any person has breached the rights and/or restrictions of access conferred by this Covenant.

8.3 Reserves Act

8.3.1 Subject to the terms and conditions set out in this Covenant, sections 93 to 105 of the Reserves Act 1977, as far as they are applicable and with the necessary modifications, apply to the Land as if the Land were a reserve.

8.4 Titles

8.4.1 This Covenant must be signed by the Commissioner of Crown Lands and the Minister and registered against the Certificate of Title to the Land.

8.5 Acceptance of Covenant

8.5.1 The parties agree to be bound by the provisions of this Covenant including during the period prior to the Covenant's registration.

8.6 Fire

- 8.6.1 The Owner must notify, as soon as practicable, the appropriate Fire Authority and the Minister in the event of wild fire threatening the Land;
- 8.6.2 If the Minister is not the appropriate Fire Authority for the Land, the Minister will render assistance to the Fire Authority in suppressing the fire if:
 - 8.6.2.1 requested to do so; or
 - 8.6.2.2 if there is in place between the Minister and the Fire Authority a formalised fire agreement under section 14 of the Forest and Rural Fires Act 1977.

9. NOTICES

- 9.1 A notice to be given under this Covenant by one party to the other is to be in writing and made by personal delivery, by pre-paid post, or by facsimile addressed to the receiving party at the address or facsimile number set out in Schedule 1.
- 9.2 A notice given in accordance with clause 9.1 will be deemed to have been received:
 - (a) in the case of personal delivery, on the date of delivery;
 - (b) in the case of pre-paid post, on the third Working Day after posting;
 - (c) in the case of facsimile, on the day on which it is dispatched or, if dispatched after 5.00pm, on the next day after the date of dispatch.
- 9.3 The Owner must notify the Minister of any change of ownership or control of all or part of the Land and must supply the Minister with the name and address of the new owner or person in control.

10. DEFAULT

- 10.1 Where either the Minister or the Owner breaches any of the terms and conditions contained in this Covenant the other party:
 - 10.1.1 may take such action as may be necessary to remedy the breach or prevent any further damage occurring as a result of the breach; and
 - 10.1.2 will also be entitled to recover from the party responsible for the breach as a debt due all reasonable costs (including solicitor/client costs) incurred by the other party as a result of remedying the breach or preventing the damage.
- 10.2 Should either the Minister or the Owner become of the reasonable view that the other party (the defaulting party) has defaulted in performance of or observance of its obligations under this Covenant then that party (notifying party) may, by written notice:
 - 10.2.1 advise the defaulting party of the default.
 - 10.2.2 state the action reasonably required of the defaulting party to perform or observe in accordance with this Covenant; and
 - 10.2.3 state a reasonable period within which the defaulting party must take action to remedy the default.

11. DISPUTE RESOLUTION PROCESSES

11.1 If any dispute arises between the Minister and the Owner in connection with this Covenant, the parties must, without prejudice to any other rights they may have under this Covenant, attempt to resolve the dispute by negotiation or other informal dispute resolution technique agreed between the parties.

11.2 Mediation

- 11.2.1 if the dispute is not capable of resolution by agreement within 14 days of written notice by one party to the other (or such further period as the parties may agree to in writing) either party may refer the dispute to mediation with a mediator agreed between the parties;
- 11.2.2 if the parties do not agree on a mediator, the President of the District Law Society in the region in which the Land is situated is to appoint the mediator.

11.3 Failure of Mediation

11.3.1 in the event that the dispute is not resolved by mediation within 2 months of the date of referral to mediation the parties agree that the provisions in the Arbitration Act 1996 will apply;

(

- 11.3.2 notwithstanding anything to the contrary in the Arbitration Act 1996, if the parties do not agree on the person to be appointed as arbitrator, the appointment is to be made by the President of the District Law Society in the region in which the Land is situated;
- 11.3.3 the parties further agree that the results of arbitration are to be binding upon the parties.

12. JOINT OBLIGATIONS

12.1 The Owner or the Minister may, by mutual agreement, carry out any work or activity or improvements or take any action either jointly or individually to better preserve the Values.

13. SPECIAL CONDITIONS

- 13.1 Special conditions relating to this Covenant are set out in Schedule 2.
- 13.2 The standard conditions contained in this Document must be read subject to any special conditions.

Executed as a Deed

deemed pursua Land Act 1998	acting under a n the Commissioner of Crown Lands int to section 80(5) of the Crown Pastoral to be the Owner of the Land for the ction 77 of the Reserves Act 1977 e of :)))))))
Witness:	<u></u>	
Address : _		
Occupation:	<u></u>	
as designated (exercising his/her section 117 of the Reserves Act 1977 Commissioner and acting for and on finister of Conservation e of :))))))
Witness:		
Address :		

Occupation:

SCHEDULE 1

1. Description of Land

The Land comprises three separate parcels which are shaded in yellow and marked CC1 on the Designations Plan.

2. Address for Service¹

The address for service (including facsimile number) of the Minister is:

C/- PO Box 5244 DUNEDIN C/- 77 Stuart Street DUNEDIN Fax (03) 477 8626

The address for service (including facsimile number) of the Owner is:

The Larches 1RD WANAKA

3. Values of Land to be Protected

The three parcels which comprise the Land adjoin a conservation area which is enclosed by a fence. The values are contiguous with the conservation area although lie out side of the boundary fence.

In conjunction with the adjoining conservation area the Land represents a refuge for native plant and animal species within an otherwise largely modified dryland landscape.

Kanuka shrublands comprise the dominant vegetation community. Other common woody species include matagouri, mingimingi, scattered plants of pohuehue (*Muehlenbeckia complexa* and *M. australis*), porcupine shrub, the tree daisy *Olearia odorata*, bush lawyer (*Rubus schmidelioides var. subpauperatus*), and native broom (*Carmichaelia petriei*). Herb and sedge diversity under the shrubland is good. Lower terrace and streamside shrubland has a high component of exotic herbs and grasses and briar. Koromiko, prickly shield fern and little hard fern are present in some damp streamside locations. Various other native dryland grasses and herbs, including four species from the *Elymus* genus and the nationally naturally uncommon matweed *Raoulia beauverdii* are present.

Bracken interspersed with seedlings of woody species is common in the upper reaches of the Land.

ĺ

¹ State street address not Post Office Box number.

DOCDM -55497 – Conservation Covenant under Reserves Act 1977 – Version 5.0 DOCDM -475818 – The Larches CC1.

1

SCHEDULE 2

Special Conditions

Clause 3.1.1 is deleted and replaced with the following:

3.1.1 grazing of the Land by livestock other than sheep.

- 2 The Minister shall establish a number of photo monitoring points to record the condition the Land. This monitoring programme can be expanded to include more quantitative methods such as vegetation monitoring transects if the Minister so wishes.
- Notwithstanding clauses 3.1.6, 3.1.8 and 3.1.9 the Owner may maintain and upgrade an existing disused reservoir and water race within their current foot print. The Owner may lay new piping along the line of the water race. The reservoir is centred on grid reference NZTM: 1292259 mE 5035413 mN. The water race lies between NZTM: 1292279 mE 5035450 mN and 1292577 mE 5035385 mN. The Owner must notify the Minister before carrying out any such works. The Owner is responsible for attaining any consents required under the Resource Management Act 1991 for earth works and the taking of water.

DOCDM -55497 – Conservation Covenant under Reserves Act 1977 – Version 5.0 DOCDM -475818 – The Larches CC1.

September 2006 07 January 20010

<u>GRANT</u> of

Correct for the purposes of the Land Transfer Act 1952

Solicitor for the Minister

CONSERVATION COVENANT UNDER SECTION 77 OF THE RESERVES ACT 1977 FOR CROWN PASTORAL LAND ACT 1998 PURPOSES

COMMISSIONER OF CROWN LANDS

to

MINISTER OF CONSERVATION

Solicitor Department of Conservation DUNEDIN

DOCDM -55497 - Conservation Covenant under Reserves Act 1977 - Version 5.0 DOCDM -475818 - The Larches CC1.

September 2006 07 January 20010 (

Appendix 9 Form of Covenant to be Created (Shown as CC2 on the Plan)

RELEASED UNDER THE OFFICIAL INFORMATION ACT

DATED ______

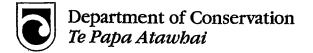
Between

COMMISSIONER OF CROWN LANDS Pursuant to Section 80 of the Crown Pastoral Land Act 1998

and

MINISTER OF CONSERVATION ("the Minister")

COVENANT UNDER RESERVES ACT 1977 FOR CROWN PASTORAL LAND ACT 1998 PURPOSES



DOCDM -90094 – Conservation Covenant under Reserves Act 1977 – Version 5.0 DOCDM -192279 Larches Landscape CC2

THIS DEED of COVENANT is made the day of

BETWEEN COMMISSIONER OF CROWN LANDS acting pursuant to section 80 of the Crown Pastoral Land Act 1998

AND MINISTER OF CONSERVATION

BACKGROUND

- A. The Commissioner of Crown Lands is deemed for the purposes of section 77 of the Reserves Act 1977 to be the owner of the Land under section 80(5) of the Crown Pastoral Land Act 1998.
- B. The Land contains certain Values specified in Schedule 1.
- C. The parties agree that the Land should be managed so as to preserve the particular Values specified in Schedule 1, and that such purpose can be achieved without the Minister acquiring a fee simple or leasehold interest in the Land.
- D. An approved plan designating the Land as land over which a Covenant under section 77 of the Reserves Act 1977 is to be created has been registered under section 64 of the Crown Pastoral Land Act 1998.
- E. The Commissioner of Crown Lands has agreed to grant the Minister a Covenant over the Land to preserve the particular Values specified in Schedule 1.

OPERATIVE PARTS

In accordance with section 77 of the Reserves Act 1977, and with the intent that the Covenant run with the Land and bind all subsequent Owners of the Land, the Commissioner of Crown Lands and Minister agree as follows:

1. INTERPRETATION

1.1 In this Covenant unless the context otherwise requires:

means the Reserves Act 1977.		
means this Deed of Covenant made under section 77 of the Act.		
means the Director-General of Conservation.		
includes a gate.		
means a Fire Authority as defined in the Forest and Rural Fires Act 1977.		
means the land described in Schedule 1.		
means any mineral that is not a Crown owned mineral under section 2 of the Crown Minerals Act 1991.		
means the Minister of Conservation.		
includes water contained in streams the banks of which have, from time to time, been realigned.		
means the person or persons who from time to time is or are registered as the proprietor(s) of the Land.		

DOCDM -90094 -- Conservation Covenant under Reserves Act 1977 -- Version 5.0 DOCDM -192279 Larches Landscape CC2

1.2

2.

3.

3.1

"Party" (or "Parties"	means either the Minister or the Owner or both.			
"Values"	,	means any or all of the Land's natural environment, landscape amenity, wildlife, freshwater life, marine life habitat or historic values as specified in Schedule 1.			
"Working Day"		means the period between any one midnight and the next excluding Saturdays, Sundays, and statutory holidays in the place where the Land is located.			
For avoid	ance of doubt:				
1.2.1	the reference substitution c	to any statute in this Covenant extends to and includes any amendment to or of that statute;			
1.2.2	clause and c forming any	other headings are for ease of reference only and are not to be treated as part of the context or to affect the interpretation of this Covenant;			
1.2.3	words import	ing the singular number include the plural and vice versa;			
1.2.4	expressions defined in clause 1.1 bear the defined meaning in the whole of this Covenan including the Background. Where the parties disagree over the interpretation of anything contained in this Covenant and in determining the issue, the parties must have regard to the matters contained in the Background;				
1.2.5	any obligatio permit or cau	n not to do anything must be treated to include an obligation not to suffer, se the thing to be done;			
1.2.6	words import	ing one gender include the other gender;			
1.2.7	the agreemen administrators	nts contained in this Covenant bind and benefit the parties and their s and executors, successors and assigns in perpetuity;			
1.2.8	where clause agreement mu	is in this Covenant require further agreement between the parties such ust not be unreasonably withheld.			
OBJECT	IVE OF THE	COVENANT			
2.1	The Land mus	st be managed so as to preserve the Values.			
THE OW	NER'S OBLIG	ATIONS			
Unless agr	eed in writing b	y the parties, the Owner must not carry out on or in relation to the Land:			
3.1.1	grazing of the	Land by livestock;			
3.1.2	subject to clau plant;	uses 3.2.1 and 3.2.3, felling, removal or damage of any tree, shrub or other			
3.1.3	the planting of	f any species of tree, shrub or other plant;			
3.1.4	the erection of	f any Fence, building, structure or other improvement for any purpose;			
3.1.5	any burning, c	hemical spraying, top dressing or sowing of seed;			
3.1.6	any cultivation	n, earth works or other soil disturbances;			
3.1.7	any archaeolog	gical or other scientific research involving disturbance of the soil;			
3.1.8	the damming,	diverting or taking of Natural Water;			

September 2006 9 October 2007 (

(

- 3.1.9 any action which will cause deterioration in the natural flow, supply, quantity, or quality of water of any stream, river, lake, pond, marsh, or any other water resource affecting the Land;
- 3.1.10 any other activity which might have an adverse effect on the Values.
- 3.1.11 any prospecting or mining for Minerals, coal or other deposit or moving or removal of rock of any kind on or under the Land;
- 3.1.12 the erection of utility transmission lines across the Land.
- 3.2 The Owner must:

ļ

- 3.2.1 eradicate or control all weeds and pests on the Land to the extent required by any statute; and in particular comply with the provisions of, and any notices given under, the Biosecurity Act 1993;
- 3.2.2 if it is safe to do so, assist the Fire Authority to extinguish any wildfire upon or threatening the Land;
- 3.2.3 keep the Land free from exotic tree species;
- 3.2.4 keep the Land free from rubbish or other unsightly or offensive material arising from the Owner's use of the Land;
- 3.2.5 subject to consultation between the Owner and the Minister and observance of any reasonable conditions imposed by the Owner, grant to the Minister or authorised agent of the Minister or any employee of the Director-General, a right of access on to the Land, with or without motor vehicles, machinery, and implements of any kind, to examine and record the condition of the Land, or to carry out protection or maintenance work on the Land, or to ascertain whether the provisions of this Covenant are being observed;
- 3.2.6 keep all Fences on the boundary of the Land in good order and condition and, notwithstanding clause 3.1.4, rebuild or replace all such Fences when reasonably required except as provided in clause 4.2.

4. THE MINISTER'S OBLIGATIONS

- 4.1 The Minister must have regard to the objective specified in clause 2.1 when considering any requests for approval under this Covenant.
- 4.2 The Minister must repair and replace to its former condition any Fence or other improvement on the Land or on its boundary which may have been damaged in the course of the Minister or any person referred to in clause 3.2.5 exercising any of the rights conferred by this Covenant.

5. IMPLEMENTATION OF OBJECTIVES

- 5.1 The Minister may;
 - 5.1.1 provide to the Owner technical advice or assistance as may be necessary or desirable to assist in meeting the objectives specified in clause 2.1;
 - 5.1.2 prepare, in consultation with the Owner, a joint plan for the management of the Land to implement the objective specified in clause 2.1.

6. DURATION OF COVENANT

6.1 This Covenant binds the Minister and Owner in perpetuity to the rights and obligations contained in it.

7. OBLIGATIONS ON SALE OF LAND

- 7.1 If the Owner sells, leases, or parts with possession of the Land, the Owner must ensure that the Owner obtains the agreement of the purchaser, lessee, or assignee to comply with the terms of this Covenant, including any agreement by the purchaser, lessee, or assignee to ensure that on any subsequent sale, lease, or assignment, any subsequent purchaser, lessee, or assignee must also comply with the terms of this Covenant including this clause.
- 7.2 If for any reason this Covenant remains unregistered and the Owner fails to obtain the agreement of a purchaser, lessee, or assignee to comply with the terms of this Covenant, the Owner will continue to be liable in damages to the Minister for any breach of the Covenant committed after the Owner has parted with all interest in the Land in respect of which a breach occurs.

8. MISCELLANEOUS MATTERS

8.1 Rights

8.1.1 The rights granted by this Covenant are expressly declared to be in the nature of a covenant.

8.2 Trespass Act:

- 8.2.1 Except as provided in this Covenant, the Covenant does not diminish or affect the rights of the Owner to exercise the Owner's rights under the Trespass Act 1980 or any other statute or generally at law or otherwise;
- 8.2.2 For avoidance of doubt these rights may be exercised by the Owner if the Owner reasonably considers that any person has breached the rights and/or restrictions of access conferred by this Covenant.

8.3 Reserves Act

8.3.1 Subject to the terms and conditions set out in this Covenant, sections 93 to 105 of the Reserves Act 1977, as far as they are applicable and with the necessary modifications, apply to the Land as if the Land were a reserve.

8.4 Titles

8.4.1 This Covenant must be signed by the Commissioner of Crown Lands and the Minister and registered against the Certificate of Title to the Land.

8.5 Acceptance of Covenant

8.5.1 The parties agree to be bound by the provisions of this Covenant including during the period prior to the Covenant's registration.

8.6 **Fire**

- 8.6.1 The Owner must notify, as soon as practicable, the appropriate Fire Authority and the Minister in the event of wild fire threatening the Land;
- 8.6.2 If the Minister is not the appropriate Fire Authority for the Land, the Minister will render assistance to the Fire Authority in suppressing the fire if:
 - 8.6.2.1 requested to do so; or
 - 8.6.2.2 if there is in place between the Minister and the Fire Authority a formalised fire agreement under section 14 of the Forest and Rural Fires Act 1977.

DOCDM -90094 – Conservation Covenant under Reserves Act 1977 – Version 5.0 DOCDM -192279 Larches Landscape CC2 September 2006 9 October 2007 (

9. NOTICES

- 9.1 A notice to be given under this Covenant by one party to the other is to be in writing and made by personal delivery, by pre-paid post, or by facsimile addressed to the receiving party at the address or facsimile number set out in Schedule 1.
- 9.2 A notice given in accordance with clause 9.1 will be deemed to have been received:
 - (a) in the case of personal delivery, on the date of delivery;
 - (b) in the case of pre-paid post, on the third Working Day after posting;
 - (c) in the case of facsimile, on the day on which it is dispatched or, if dispatched after 5.00pm, on the next day after the date of dispatch.
- 9.3 The Owner must notify the Minister of any change of ownership or control of all or part of the Land and must supply the Minister with the name and address of the new owner or person in control.

10. DEFAULT

- 10.1 Where either the Minister or the Owner breaches any of the terms and conditions contained in this Covenant the other party:
 - 10.1.1 may take such action as may be necessary to remedy the breach or prevent any further damage occurring as a result of the breach; and
 - 10.1.2 will also be entitled to recover from the party responsible for the breach as a debt due all reasonable costs (including solicitor/client costs) incurred by the other party as a result of remedying the breach or preventing the damage.
- 10.2 Should either the Minister or the Owner become of the reasonable view that the other party (the defaulting party) has defaulted in performance of or observance of its obligations under this Covenant then that party (notifying party) may, by written notice:
 - 10.2.1 advise the defaulting party of the default.
 - 10.2.2 state the action reasonably required of the defaulting party to perform or observe in accordance with this Covenant; and
 - 10.2.3 state a reasonable period within which the defaulting party must take action to remedy the default.

11. DISPUTE RESOLUTION PROCESSES

11.1 If any dispute arises between the Minister and the Owner in connection with this Covenant, the parties must, without prejudice to any other rights they may have under this Covenant, attempt to resolve the dispute by negotiation or other informal dispute resolution technique agreed between the parties.

11.2 Mediation

- 11.2.1 if the dispute is not capable of resolution by agreement within 14 days of written notice by one party to the other (or such further period as the parties may agree to in writing) either party may refer the dispute to mediation with a mediator agreed between the parties;
- 11.2.2 if the parties do not agree on a mediator, the President of the District Law Society in the region in which the Land is situated is to appoint the mediator.

11.3 Failure of Mediation

11.3.1 in the event that the dispute is not resolved by mediation within 2 months of the date of referral to mediation the parties agree that the provisions in the Arbitration Act 1996 will apply;

- 11.3.2 notwithstanding anything to the contrary in the Arbitration Act 1996, if the parties do not agree on the person to be appointed as arbitrator, the appointment is to be made by the President of the District Law Society in the region in which the Land is situated;
- 11.3.3 the parties further agree that the results of arbitration are to be binding upon the parties.

12. JOINT OBLIGATIONS

12.1 The Owner or the Minister may, by mutual agreement, carry out any work or activity or improvements or take any action either jointly or individually to better preserve the Values.

13. SPECIAL CONDITIONS

- 13.1 Special conditions relating to this Covenant are set out in Schedule 2.
- 13.2 The standard conditions contained in this Document must be read subject to any special conditions.

Executed as a Deed

deemed pursuant to s Land Act 1998 to be	acting under a Commissioner of Crown Lands section 80(5) of the Crown Pastoral the Owner of the Land for the 7 of the Reserves Act 1977	
Witness:	<u></u>	
Address :		
Occupation:		
	exercising his/her 117 of the Reserves Act 1977 issioner and acting for and on r of Conservation))))))
Witness:		
Address :		
Occupation:	•	

DOCDM -90094 – Conservation Covenant under Reserves Act 1977 – Version 5.0 DOCDM -192279 Larches Landscape CC2

SCHEDULE 1

1. Description of Land

Area shaded yellow and marked CC2 on the designations plan

2. Address for Service¹

The address for service (including facsimile number) of the Minister is:

77 Lower Stuart Street PO Box 5244 DUNEDIN Phone: (03) 477 0677 Fax: (03) 4778626

The address for service of the Owner is:

The Larches 1RD WANAKA

3. Values of Land to be Protected

The Land comprises an open landscape little scarred by tracking or other earth disturbances. The area is vegetated by an intact and uniform vegetation cover dominated by short tussock species and exotic grasses. Gullies and boulder fields support discrete areas of shrubland dominated by matagouri and native broom. The area is highly visible from State Highway 89 through the Cardrona Valley, from highpoints including the Cardrona Ski Area and from parts of the Wanaka Basin. Erection of structures, the planting of trees or cutting of new tracks on the Land would compromise the visual integrity of the Cardrona Valley which is zoned as an Outstanding Natural Landscape under the Queenstown Lakes District Plan.

¹ State street address not Post Office Box number.

DOCDM -90094 – Conservation Covenant under Reserves Act 1977 – Version 5.0 DOCDM -192279 Larches Landscape CC2

SCHEDULE 2

Special Conditions

- 1. Clause 3.1.1 is deleted.
- 2. Clause 3.1.4 is deleted and replaced with the following:
 - 3.1.4 the erection of any fence, building, structure or other improvement for any purpose, other than repairing any existing fence, building, structure or other improvements on the land, or erecting any replacement fence, building, structure or other improvements on the land in place of any existing facility; excepting that a new 7 wire fence may be erected along the line marked [A-B] on the plan attached in Schedule 3 at the Owner's cost provided that no mechanical clearance of the line is undertaken.
- 3. Clause 3.1.5 is deleted and replaced with the following:

(a) any burning on the Land or

(b) chemical spraying of shrublands located on boulder fields, bluffs or on the margins of water courses.

- 4. Clause 3.1.6 is deleted and replaced with the following:
 - 3.1.6 any cultivation, earth works or other soil disturbances, apart from any such activity required to maintain existing vehicle tracks through the land as marked on the plan attached in Schedule 3, to a standard appropriate for four wheel drive vehicles provided that:
 - (a) a digger operated by a competent operator is to be used for all track maintenance,
 - (b) frequent cut outs are constructed.
 - (c) batters are graded off to merge with the land form.

(

(

<u>GRANT</u> of

Correct for the purposes of the Land Transfer Act 1952

Solicitor for the Minister

CONSERVATION COVENANT UNDER SECTION 77 OF THE RESERVES ACT 1977 FOR CROWN PASTORAL LAND ACT 1998 PURPOSES

COMMISSIONER OF CROWN LANDS

to

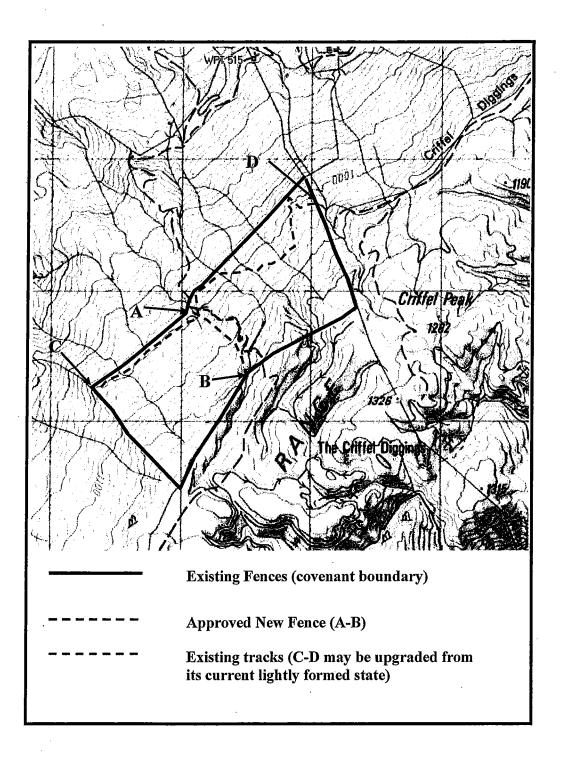
MINISTER OF CONSERVATION

Solicitor Department of Conservation DUNEDIN

DOCDM -90094 – Conservation Covenant under Reserves Act 1977 – Version 5.0 DOCDM -192279 Larches Landscape CC2

Schedule 3

Covenant Area Plan



DOCDM -90094 – Conservation Covenant under Reserves Act 1977 – Version 5.0 DOCDM -192279 Larches Landscape CC2